

Figure 1-1
Project Area

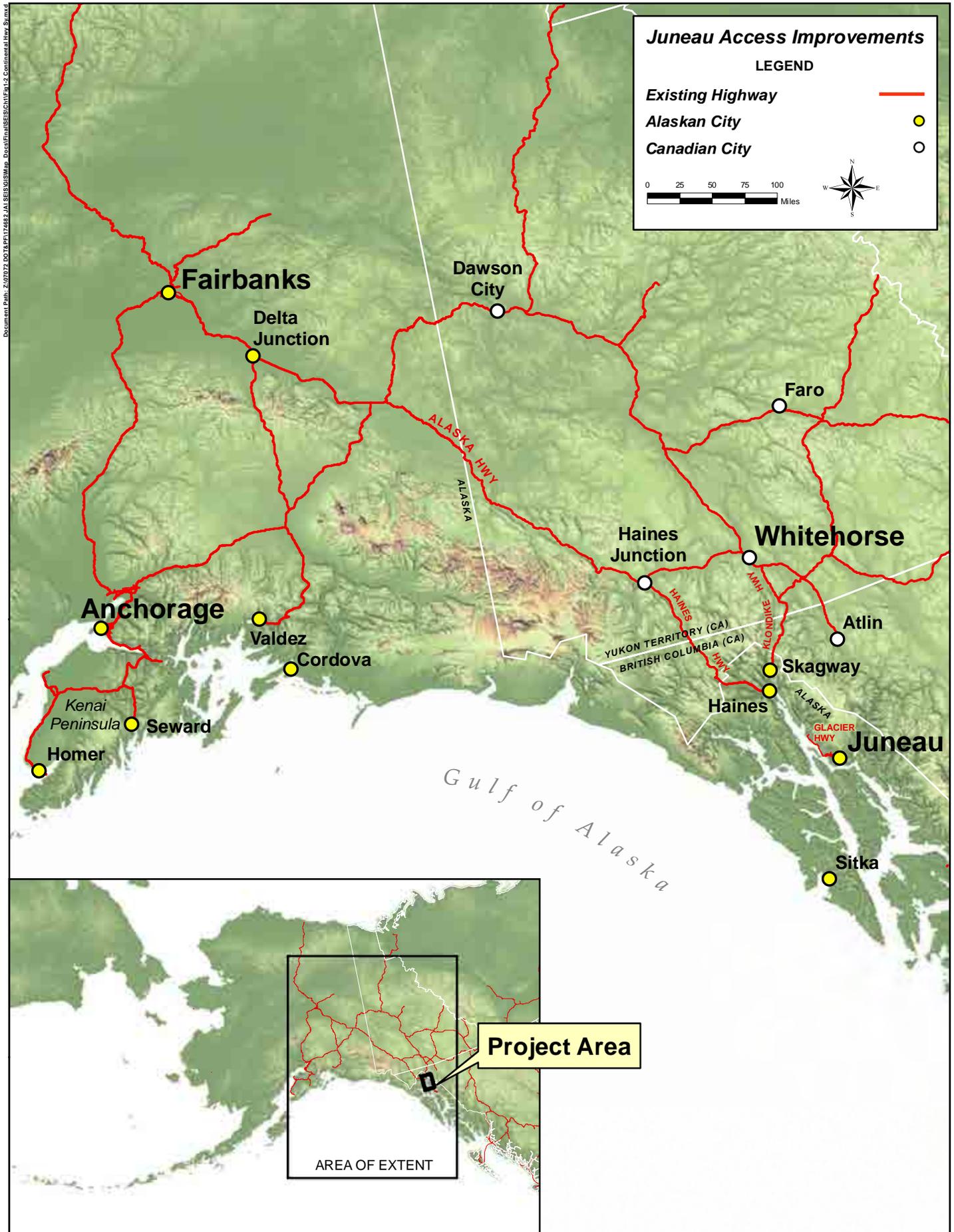


Figure 1-2
Continental Highway System

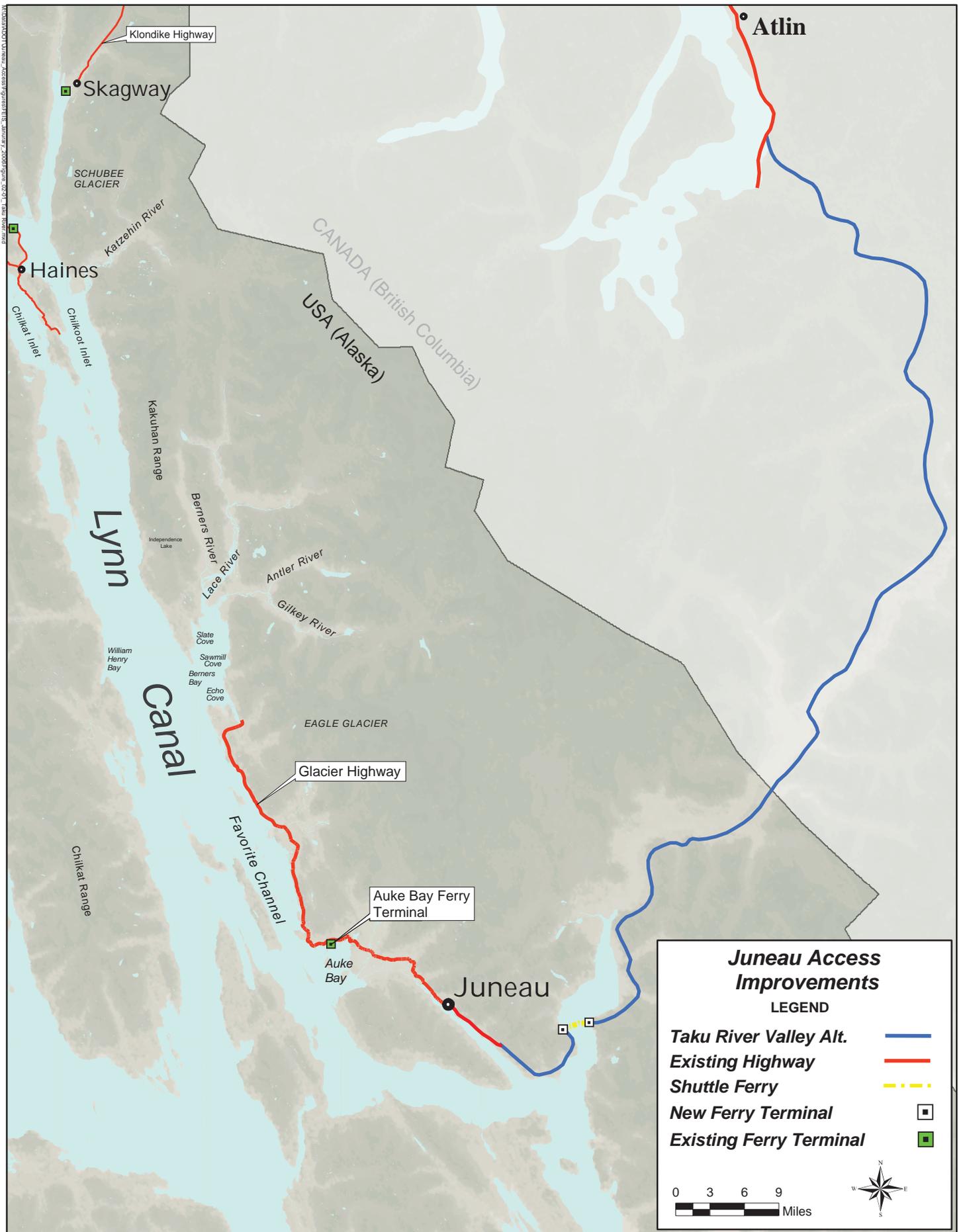


Figure 2-1
 Taku River Valley Highway Alternative

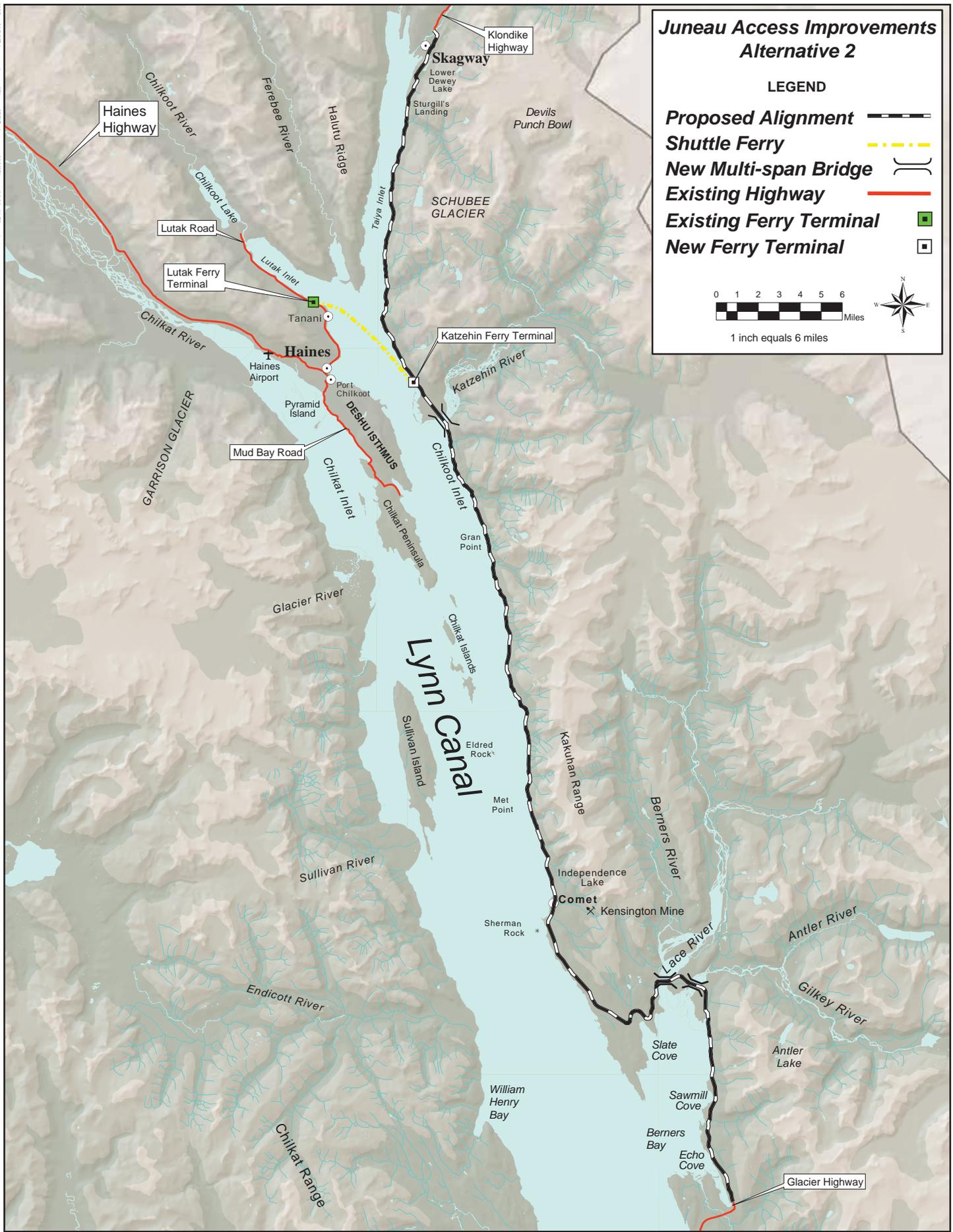


Figure 2-2
Alternative 2 : East Lynn Canal Highway with Katzehin Ferry Terminal

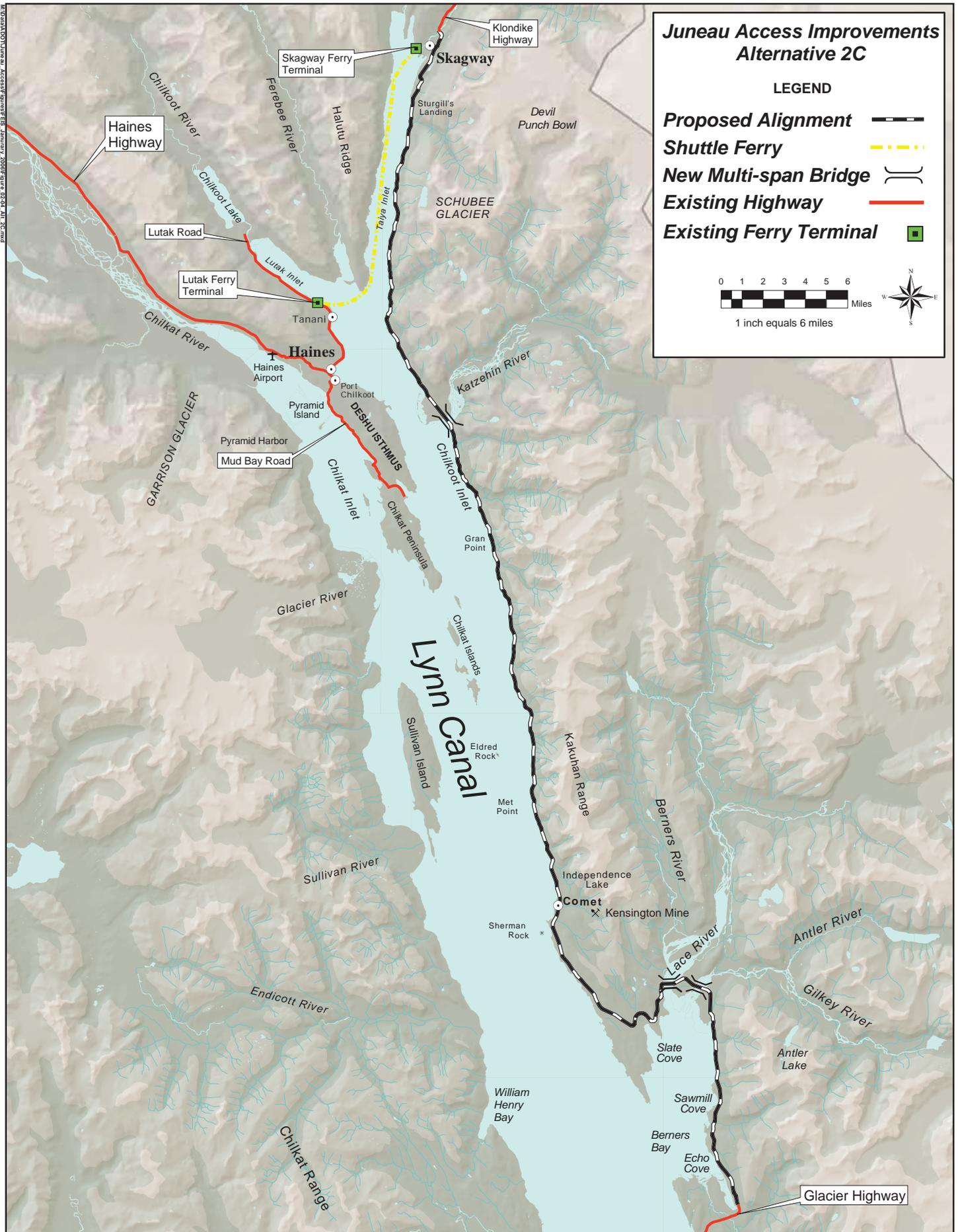


Figure 2-4
Alternative 2C: East Lynn Canal Highway with Haines/Skagway Shuttle

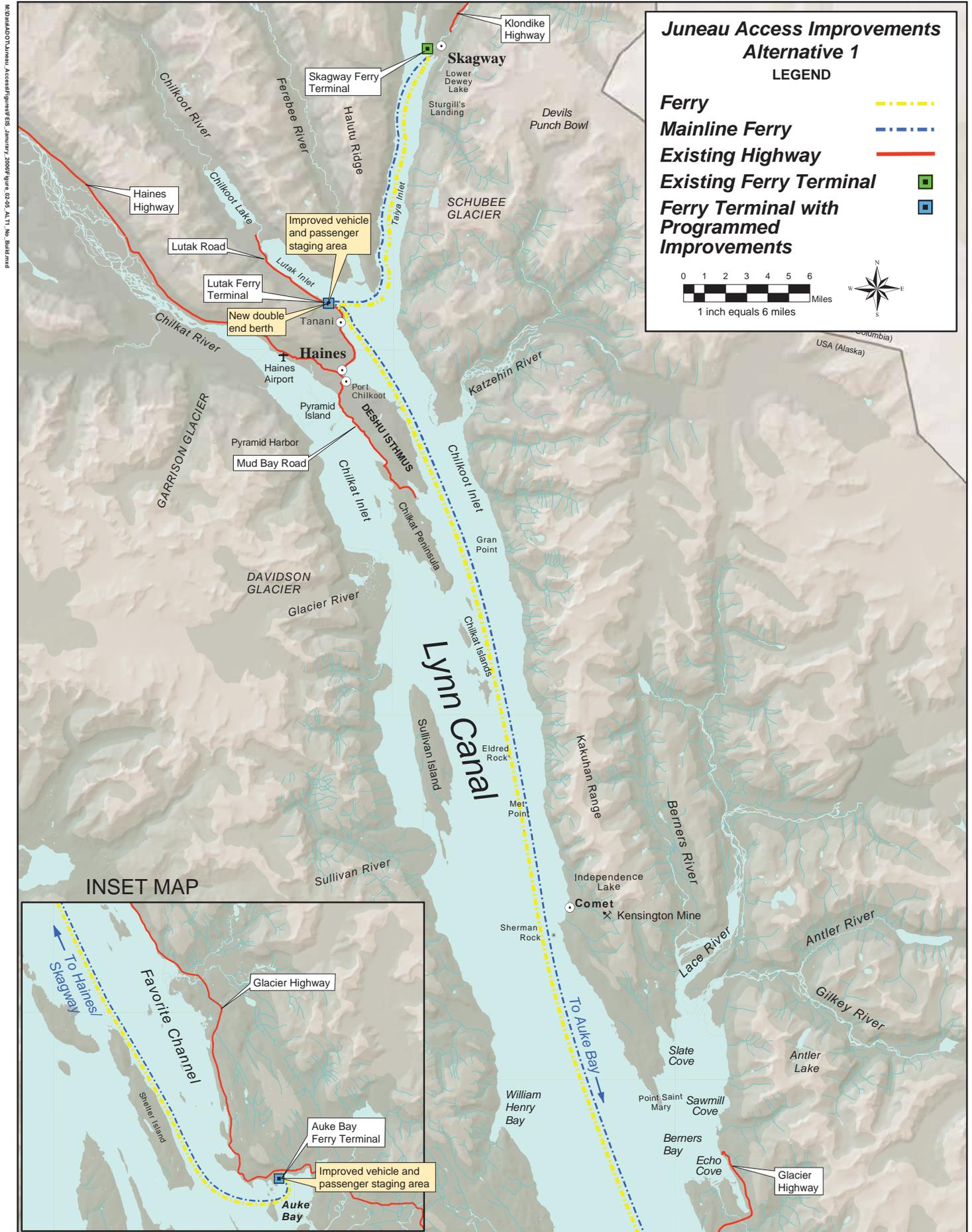


Figure 2-5
Alternative 1: No Action Alternative

M:\04\001\Juneau_AccessImprovements_January_2006\Figure_02-05_A1T1_No_Build.mxd

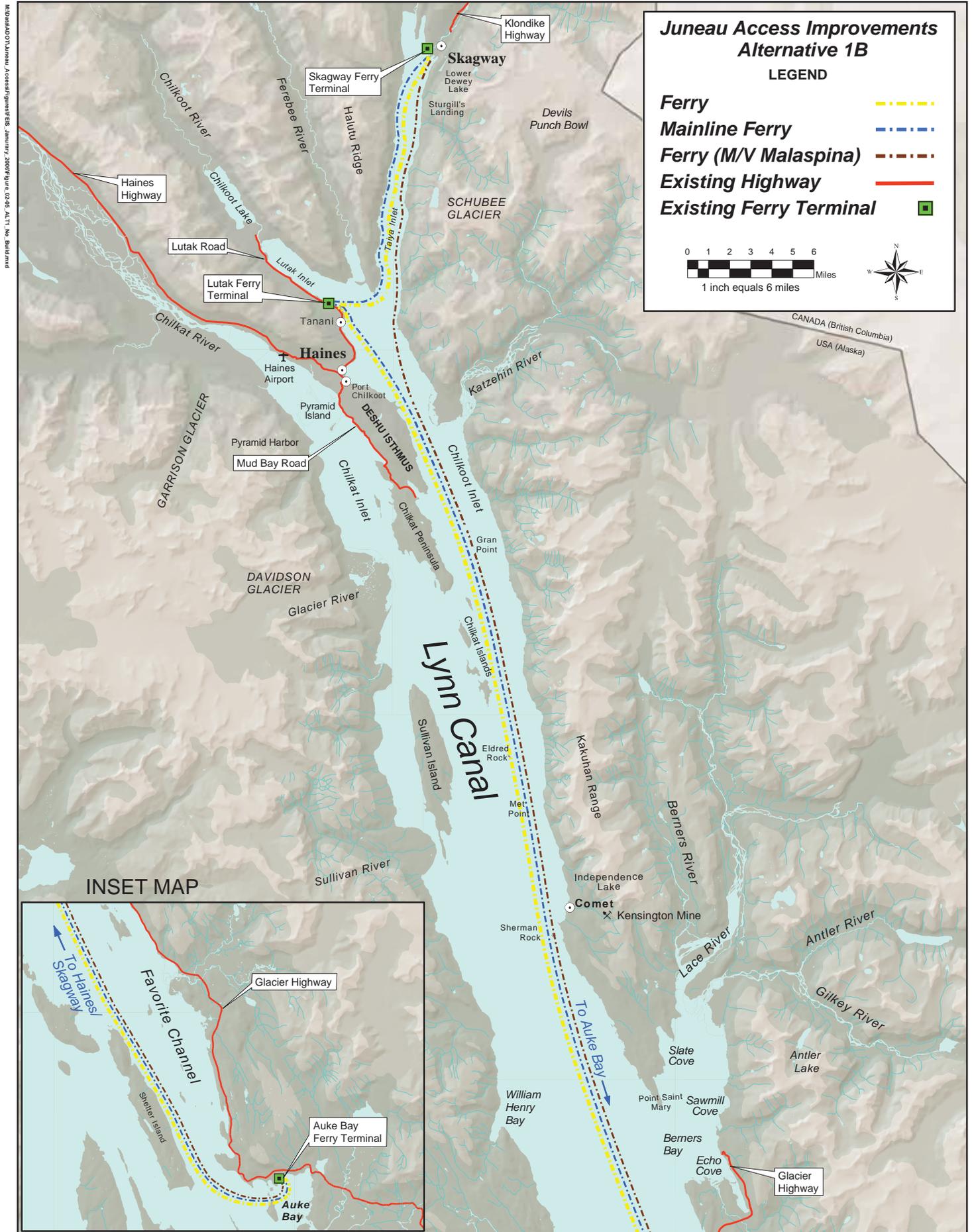
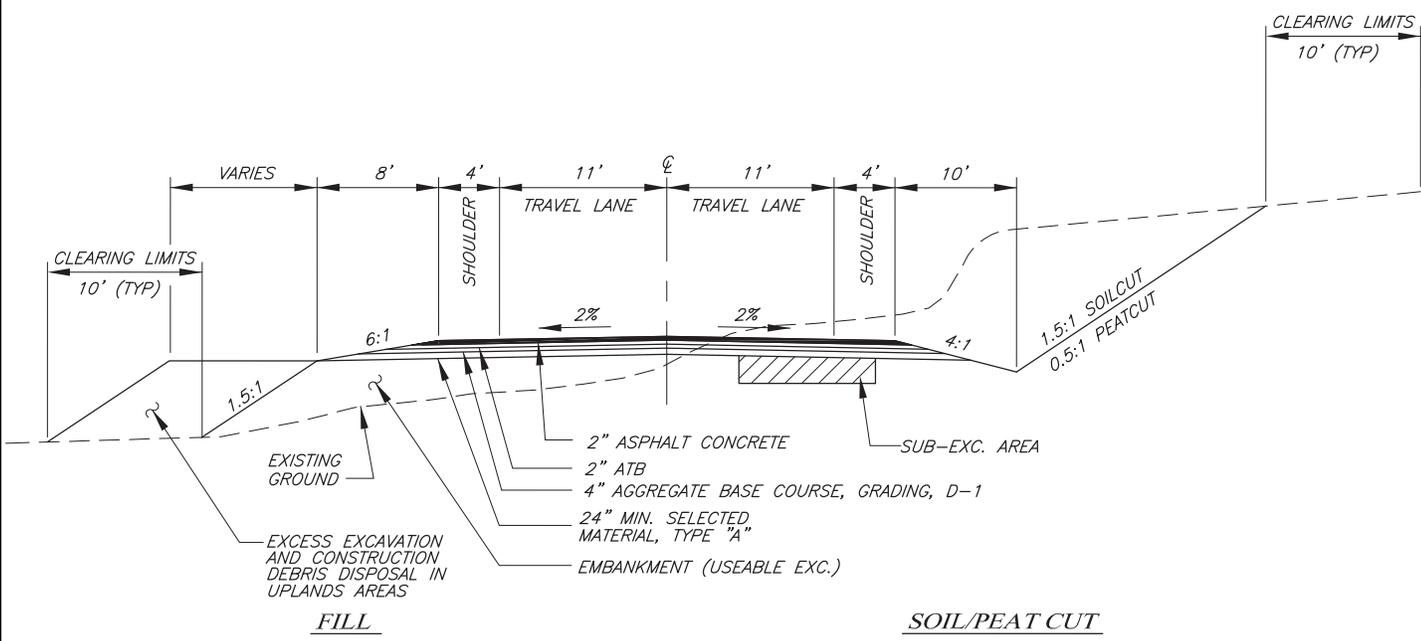


Figure 2-6
Alternative 1B: Enhanced Service with Existing AMHS Assets

M:\04\07\Juneau_AccessImprovements_January_2006\Figure_02-06_A111_No_Build.mxd

**Juneau Access Improvements
Typical Roadway Section**

*Cut and Fill Typical
Both Sides of Roadway*



TYPICAL ROADWAY SECTION

CUT AND FILL TYPICAL BOTH SIDES OF ROADWAY

**Figure 2-7b
Typical Roadway Section**

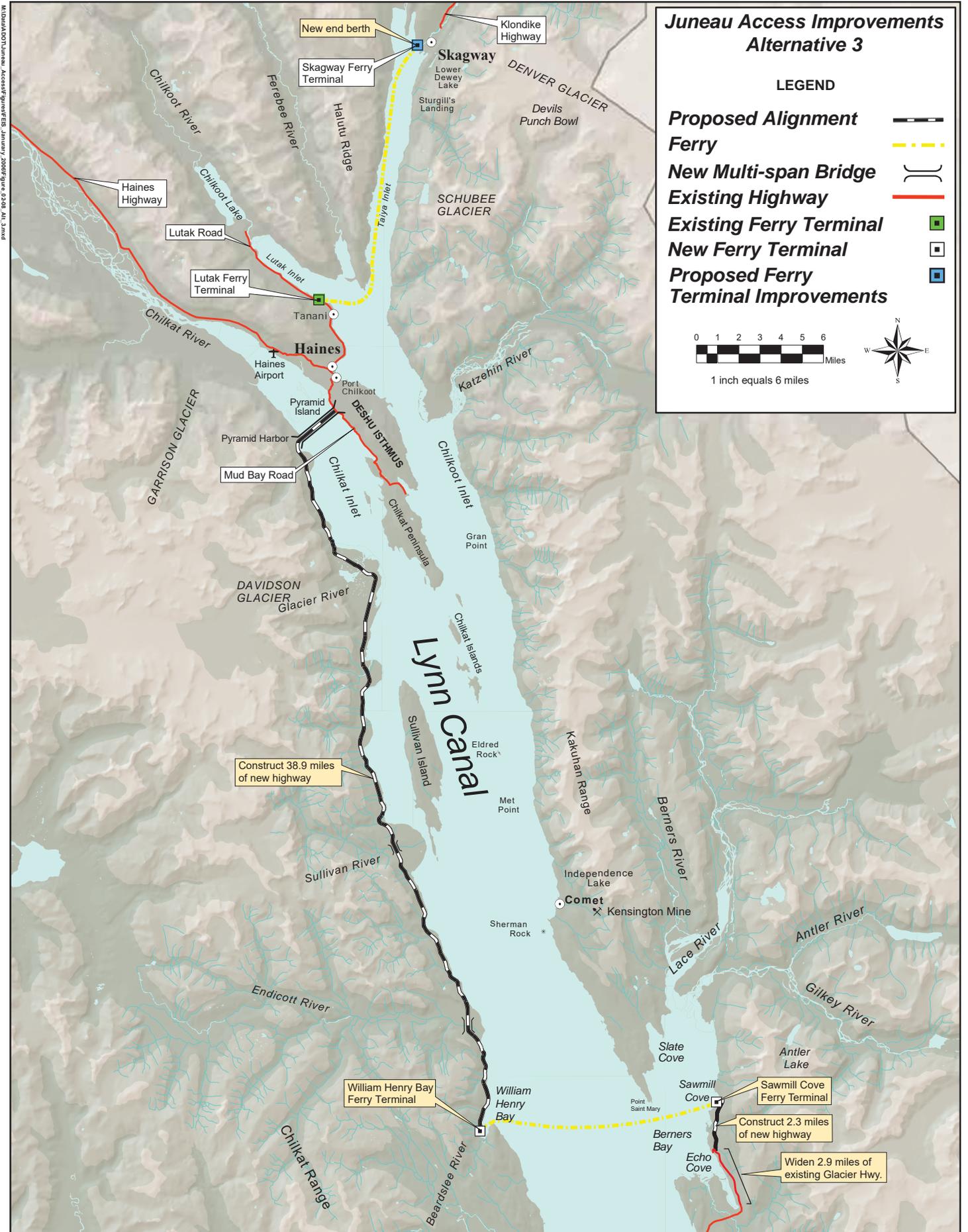


Figure 2-8
Alternative 3: West Lynn Canal Highway

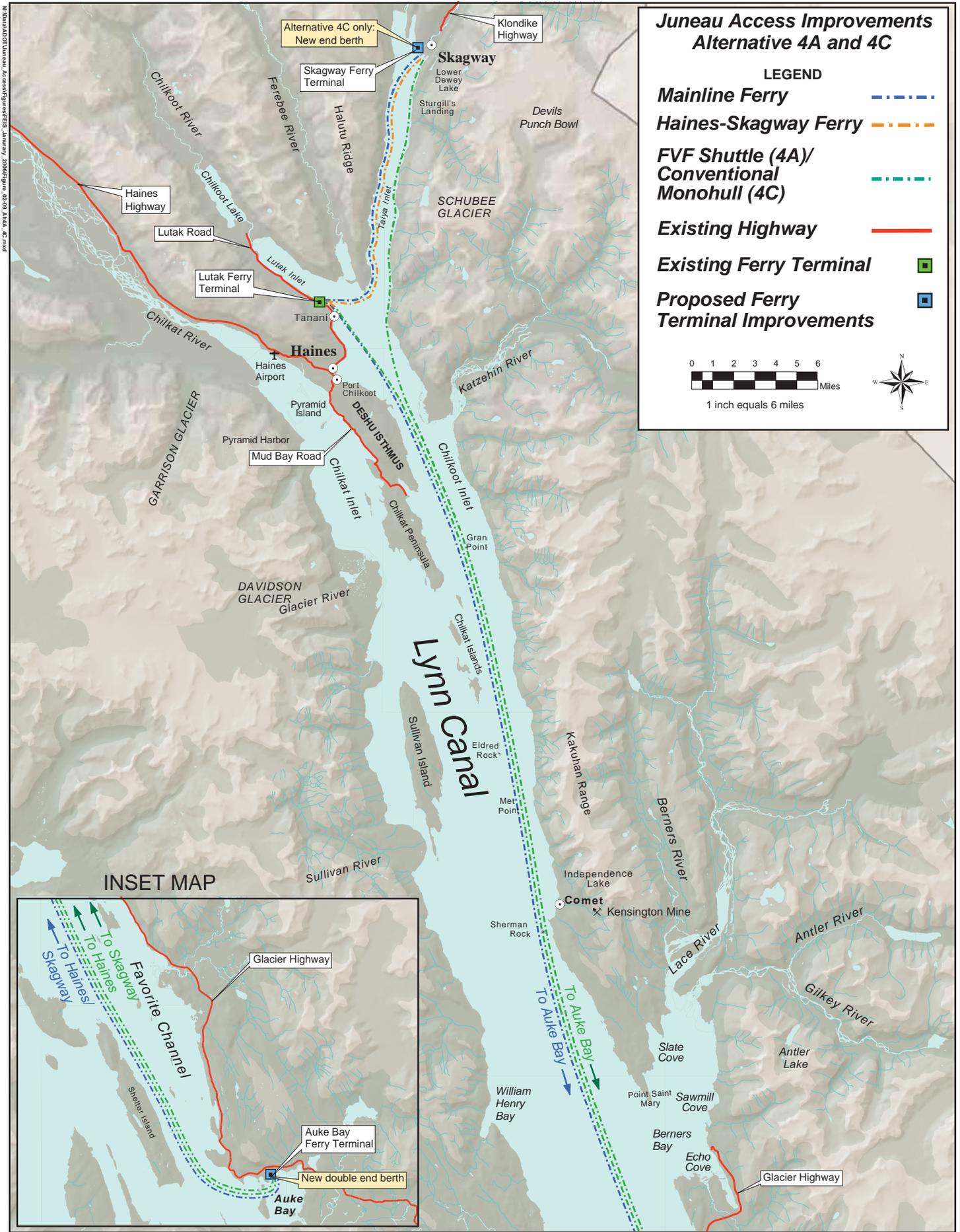


Figure 2-9
Alternative 4A: Fast Vehicle Ferry (FVF) and Alternative 4C: Conventional Monohull Shuttle Service from Auke Bay

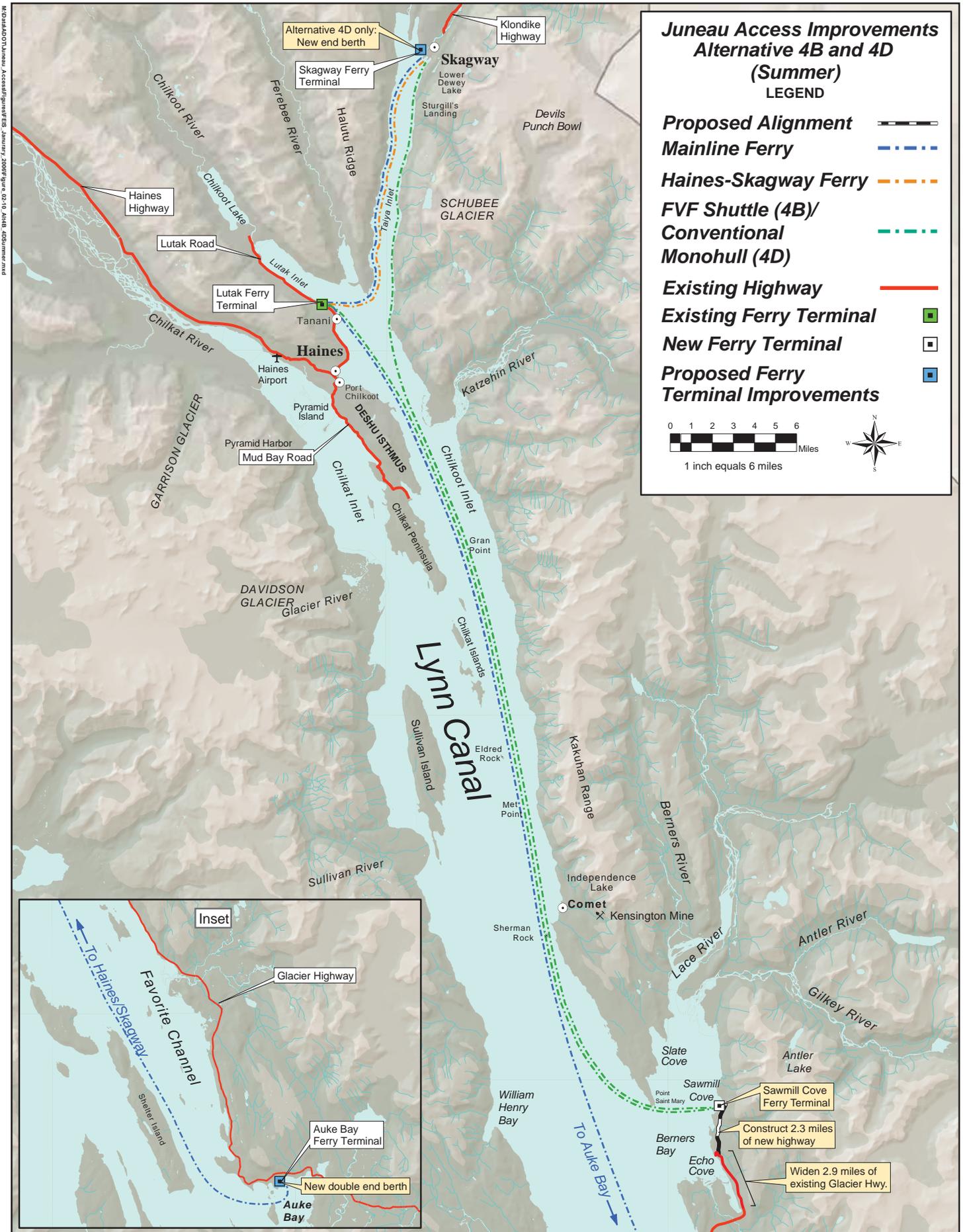


Figure 2-10
Alternative 4B: Fast Vehicle Ferry (FVF) and Alternative 4D: Conventional Monohull Shuttle Service
from Berners Bay (Summer)

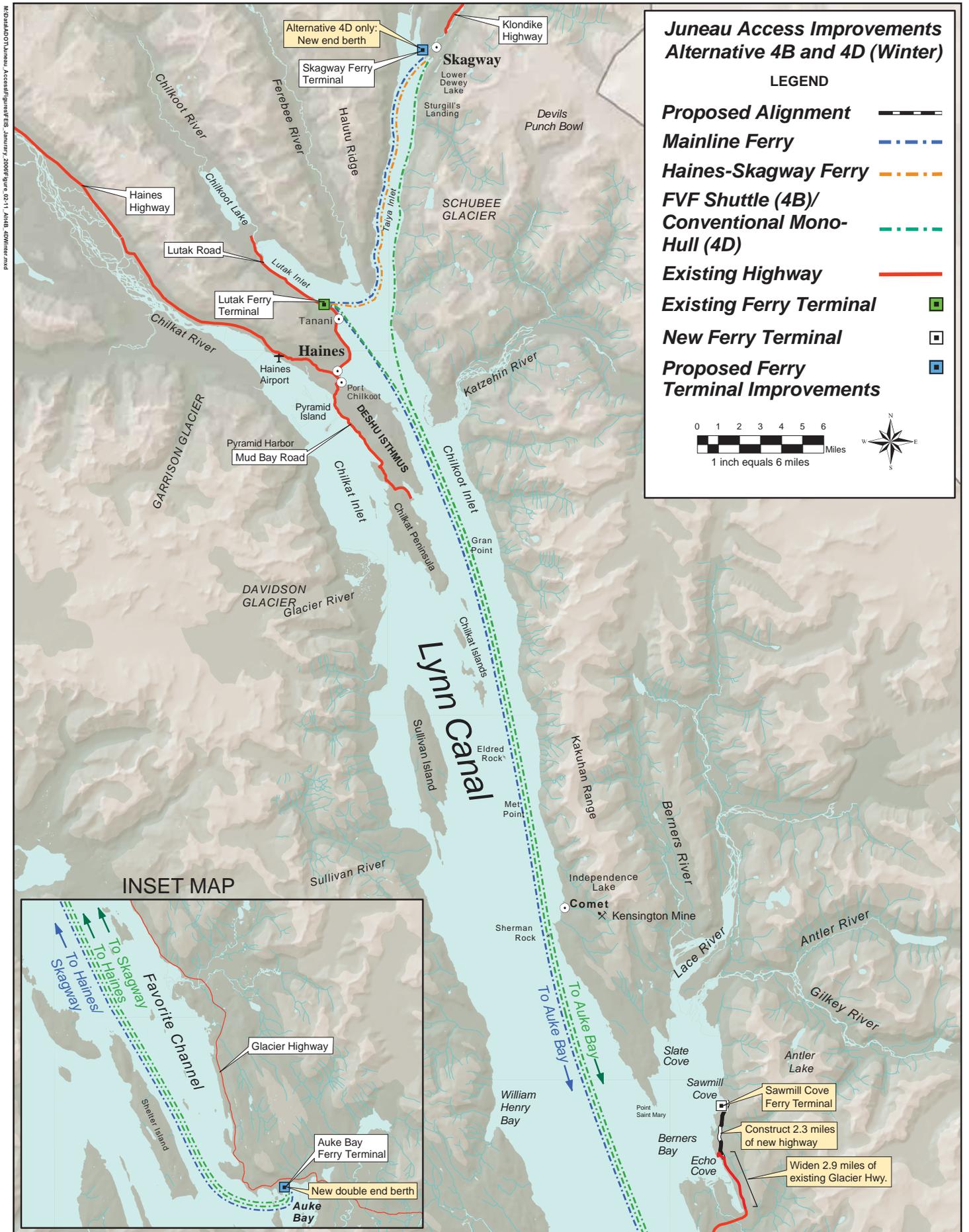


Figure 2-11
Alternative 4B: Fast Vehicle Ferry (FVF) and Alternative 4D: Conventional Monohull Shuttle Service from Auke Bay (Winter)

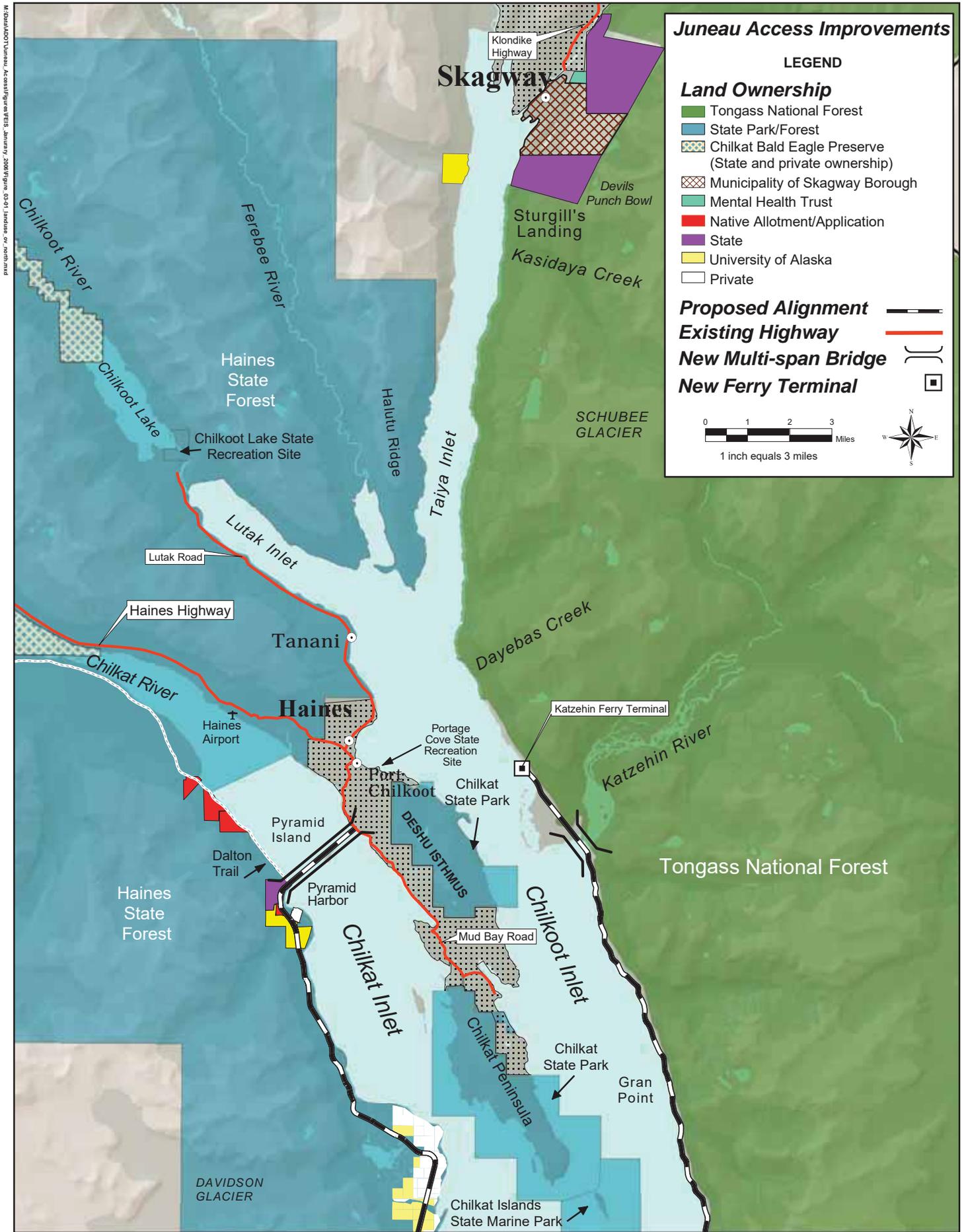


Figure 3-1
Land Ownership at Northern End of Lynn Canal

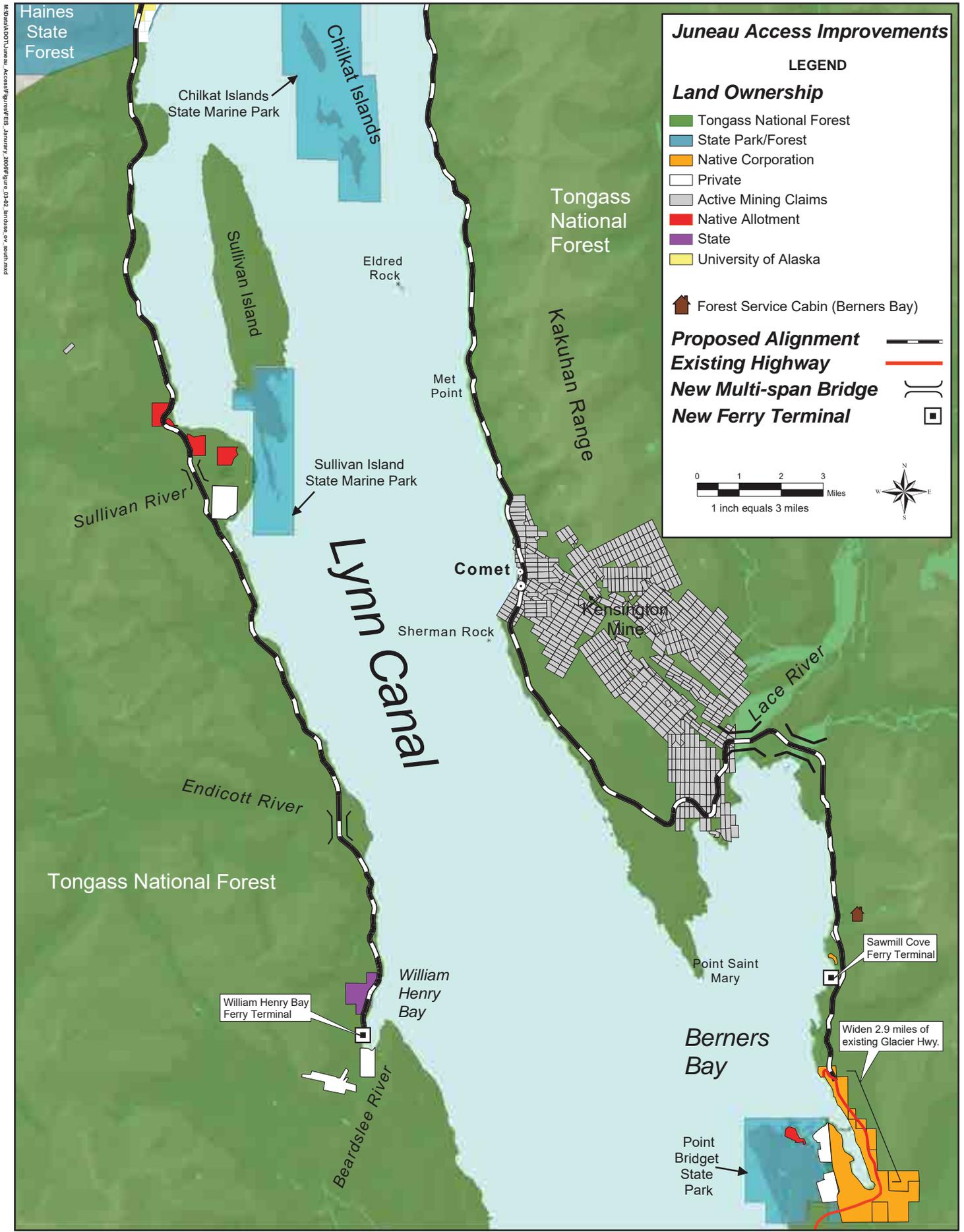


Figure 3-2
Land Ownership at Southern End of Lynn Canal

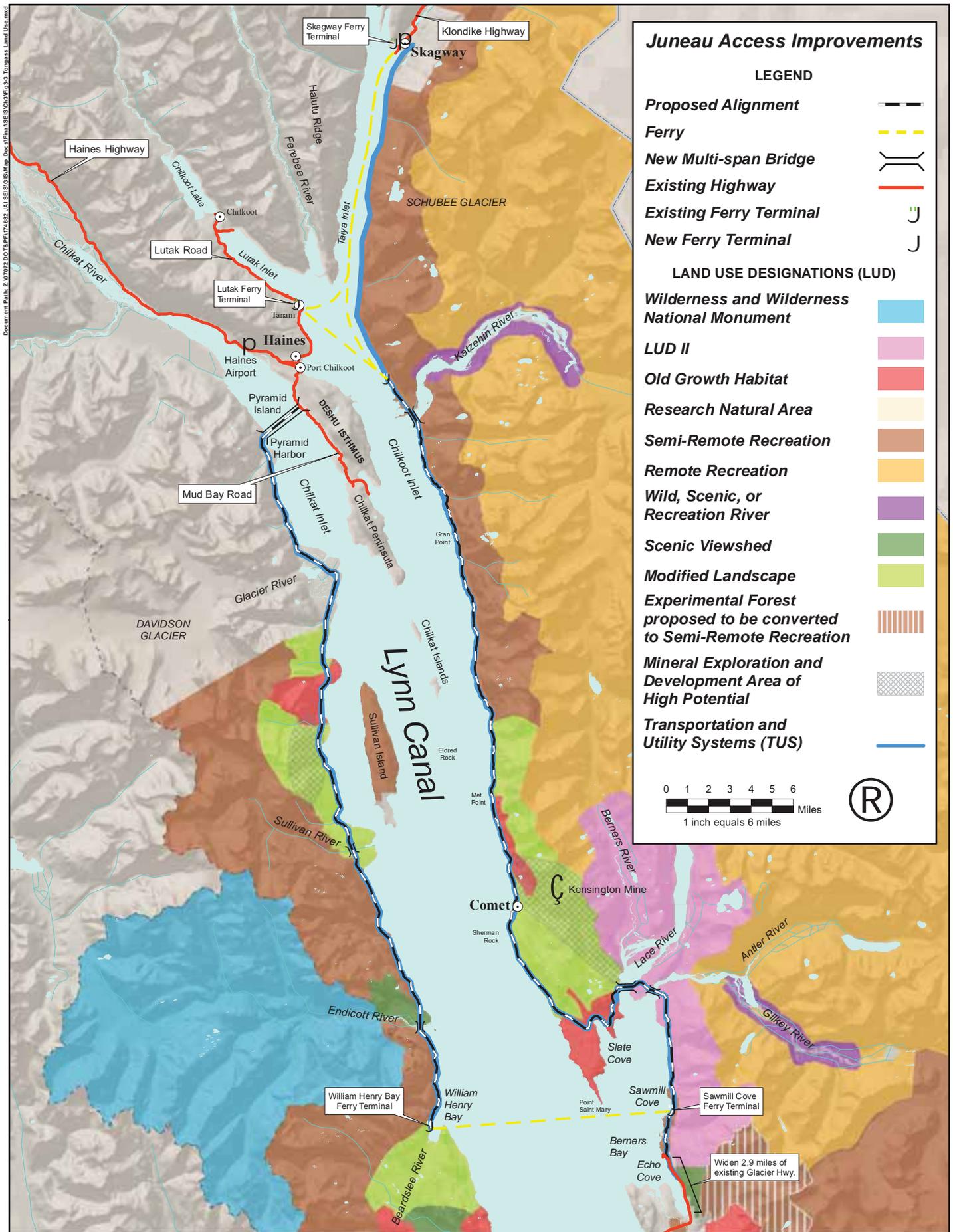


Figure 3-3
Tongass Land and Resources Management Plan (2008) Land Use Designations

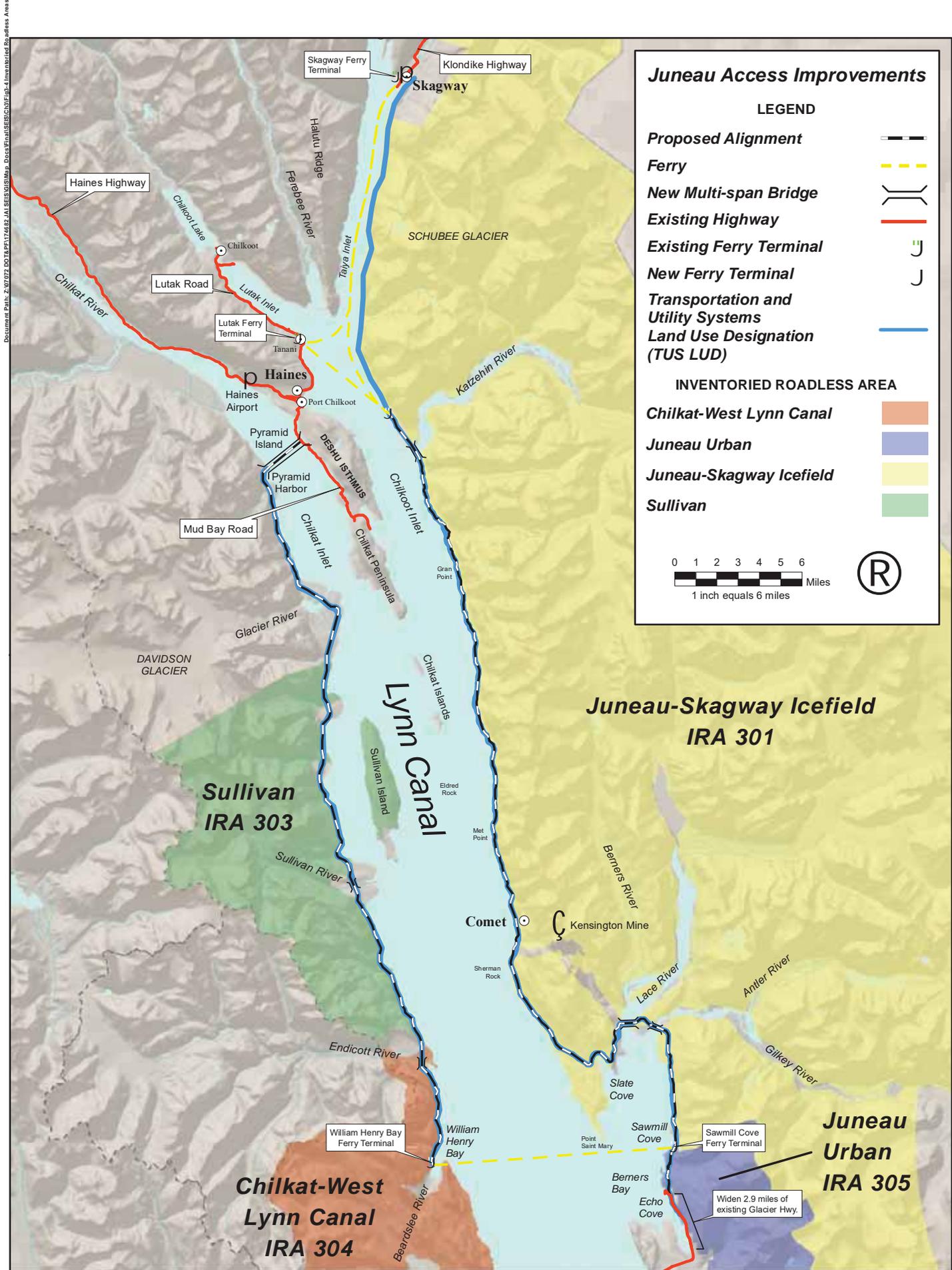


Figure 3-4
Invented Roadless Areas

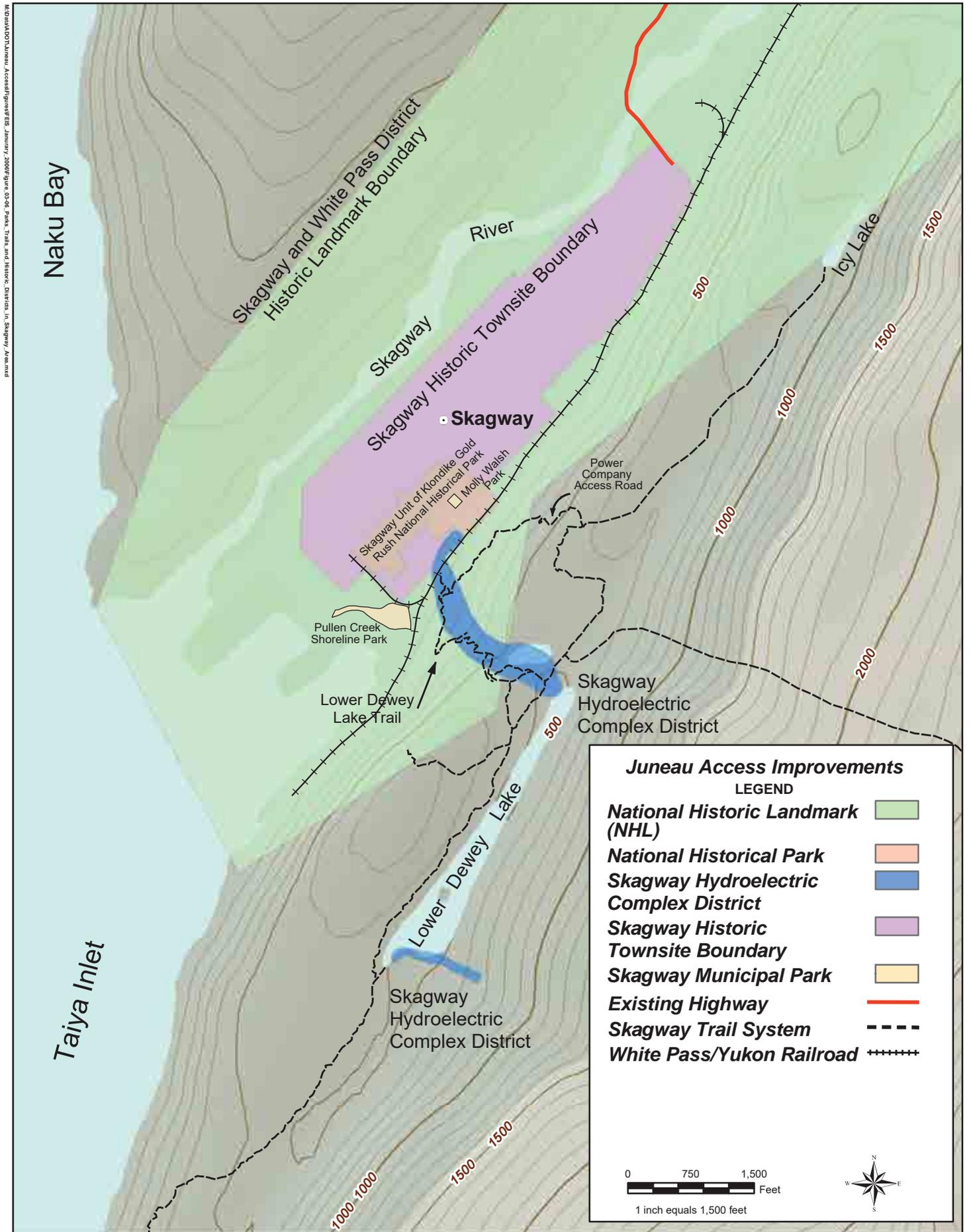


Figure 3-5
Parks, Trails and Historic Districts in the Skagway Area

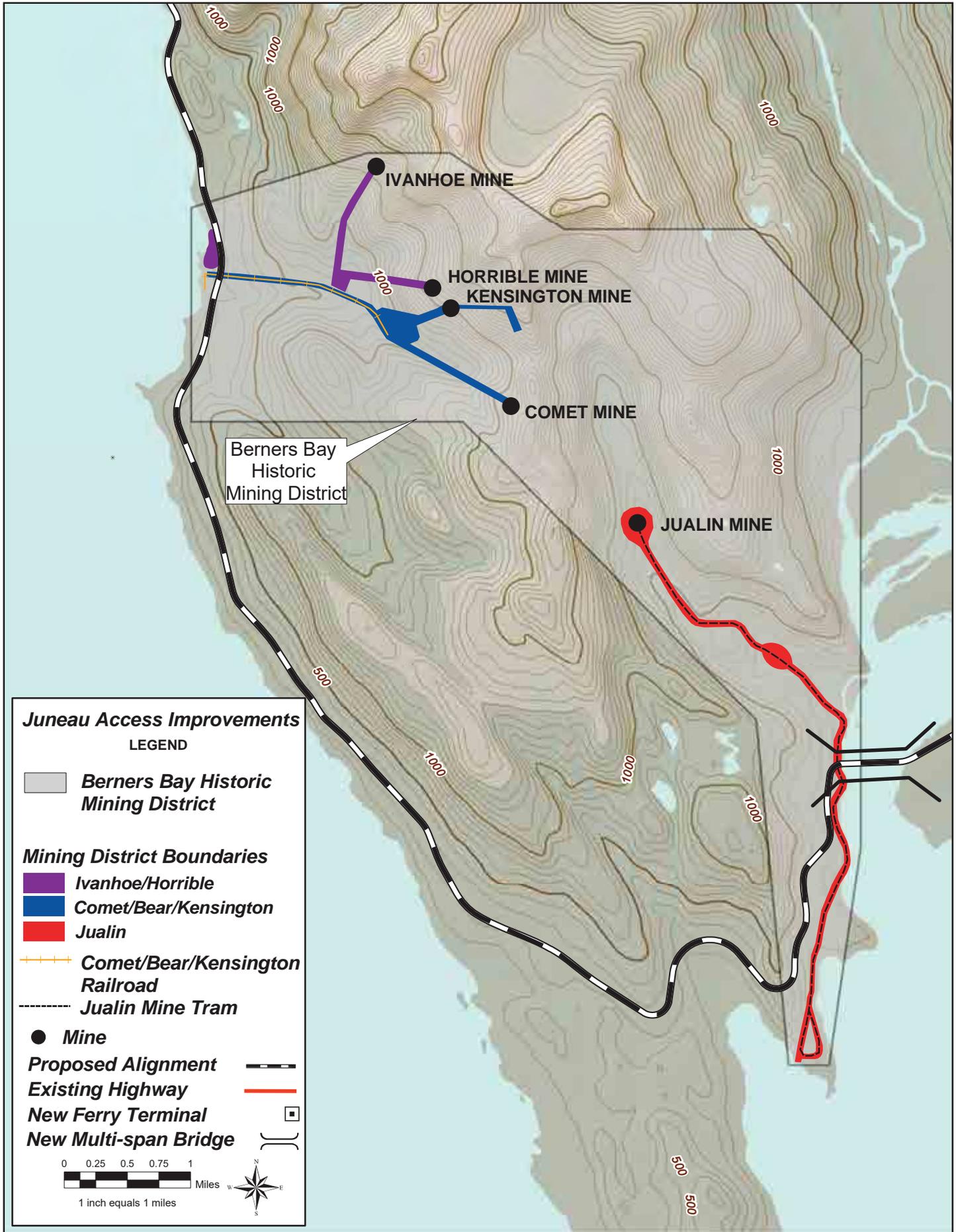


Figure 3-6
Historic Mining Districts in East Lynn Canal Area

Juneau Access Improvements

LEGEND

Subsistence (Skagway)

- Invertebrates
- Salmon
- Finfish
- Marine Mammals

Proposed Alignment

Existing Highway

New Multi-span Bridge

New Ferry Terminal

0 1 2 3 4 5 6 Miles

1 inch equals 6 miles

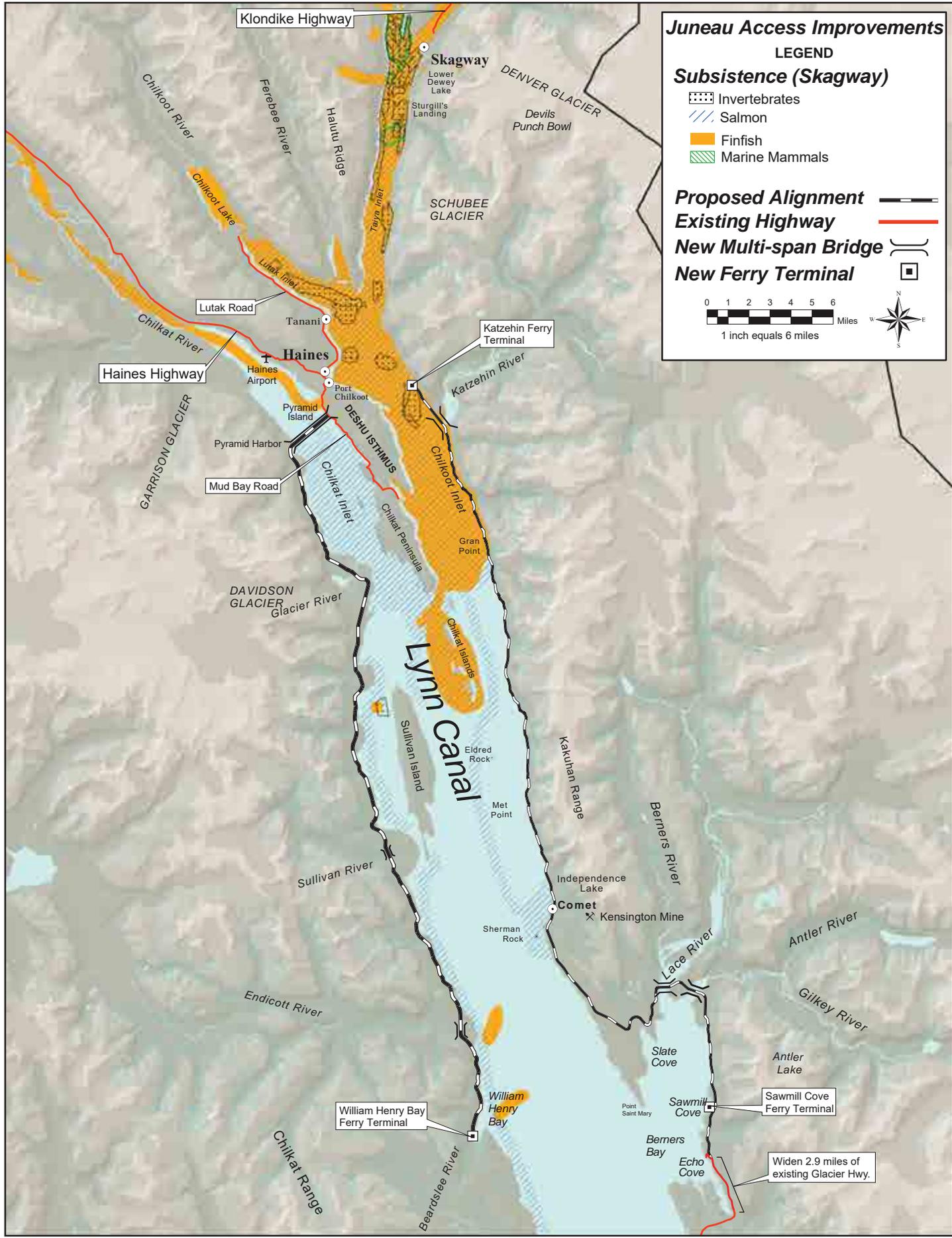


Figure 3-7
Skagway Subsistence

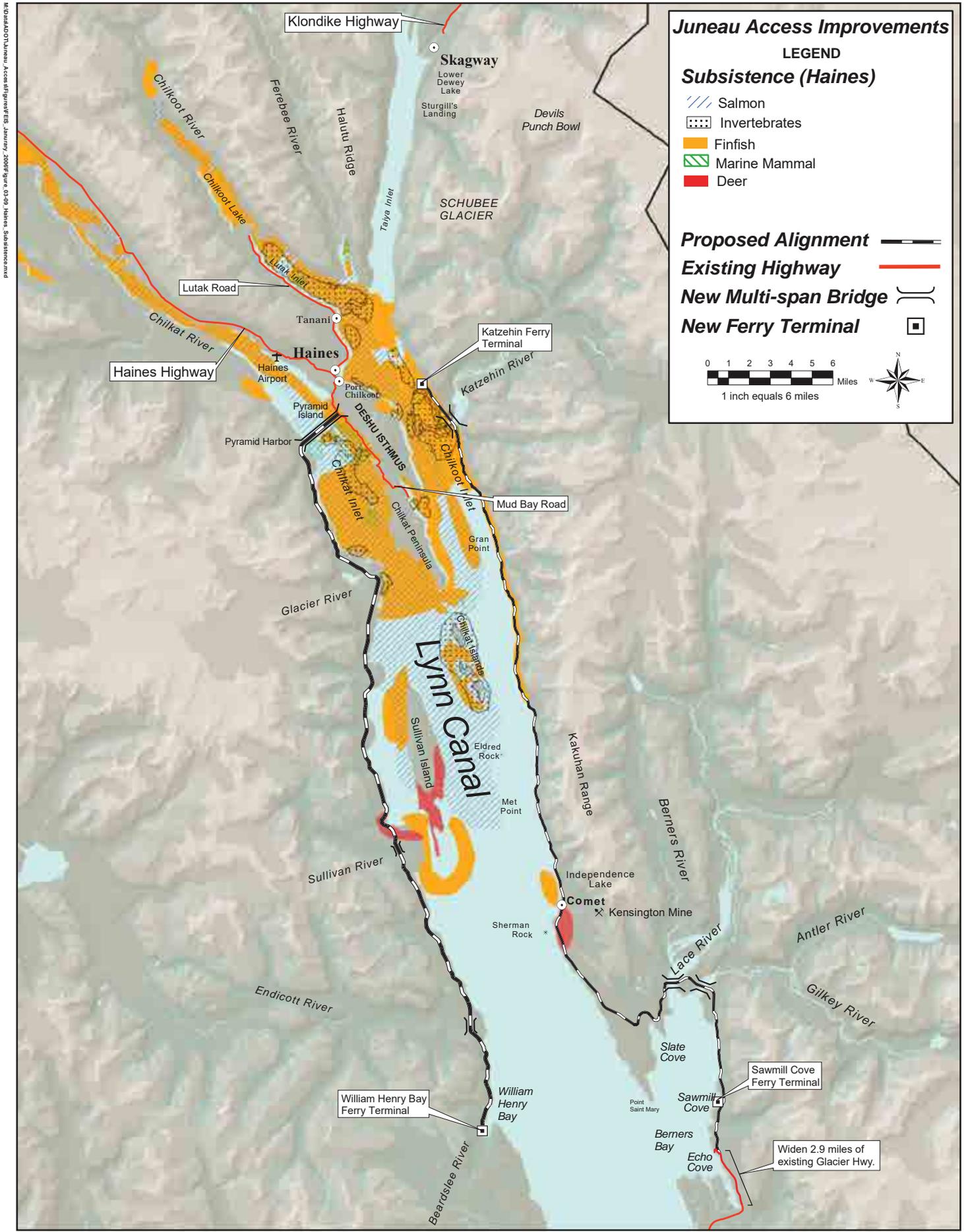


Figure 3-8
Haines Subsistence

Juneau Access Improvements

LEGEND

Subsistence (Klukwan)

- Finfish
- Salmon
- Halibut

Proposed Alignment

Existing Highway

New Multi-span Bridge

New Ferry Terminal

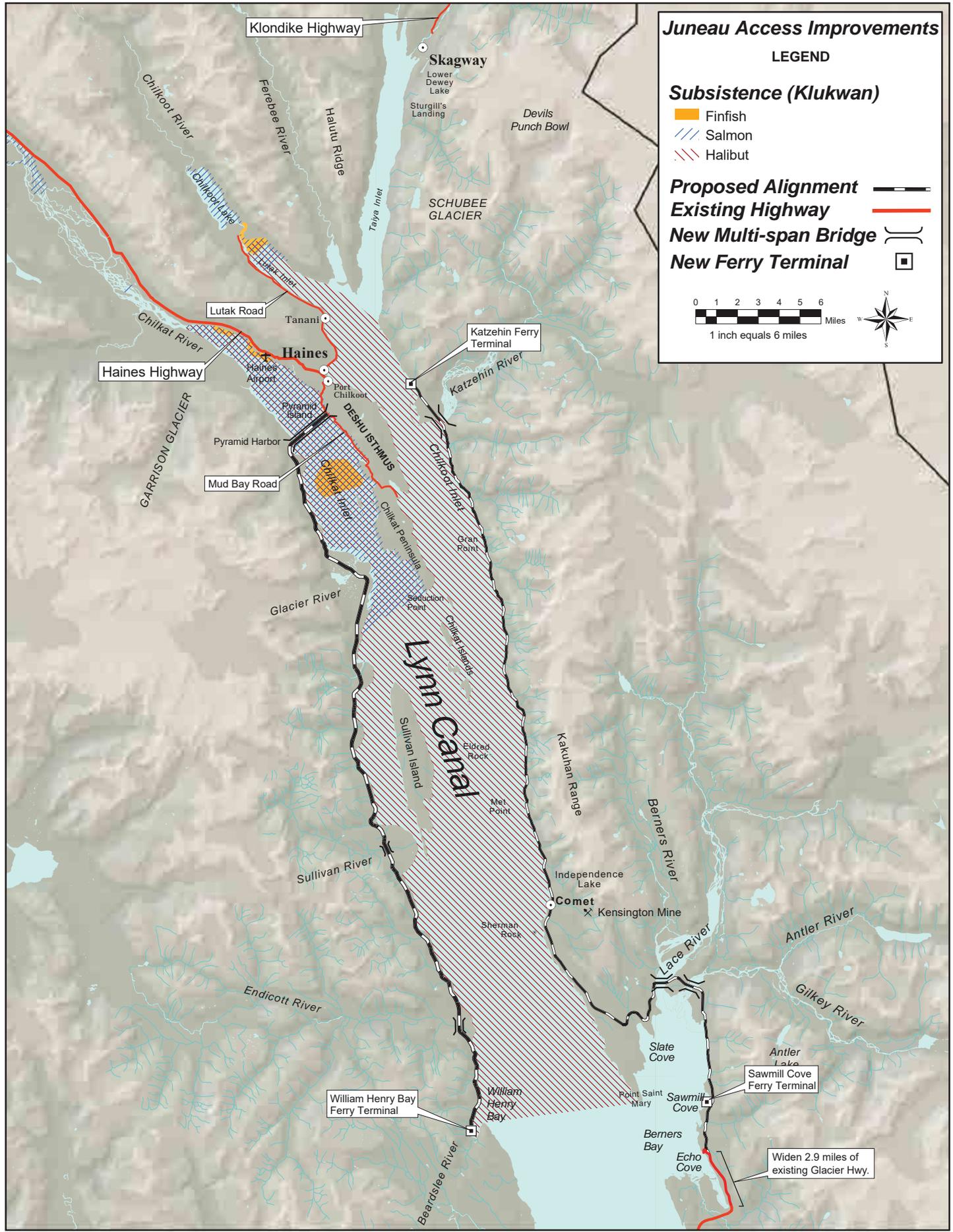


Figure 3-9
Klukwan Subsistence

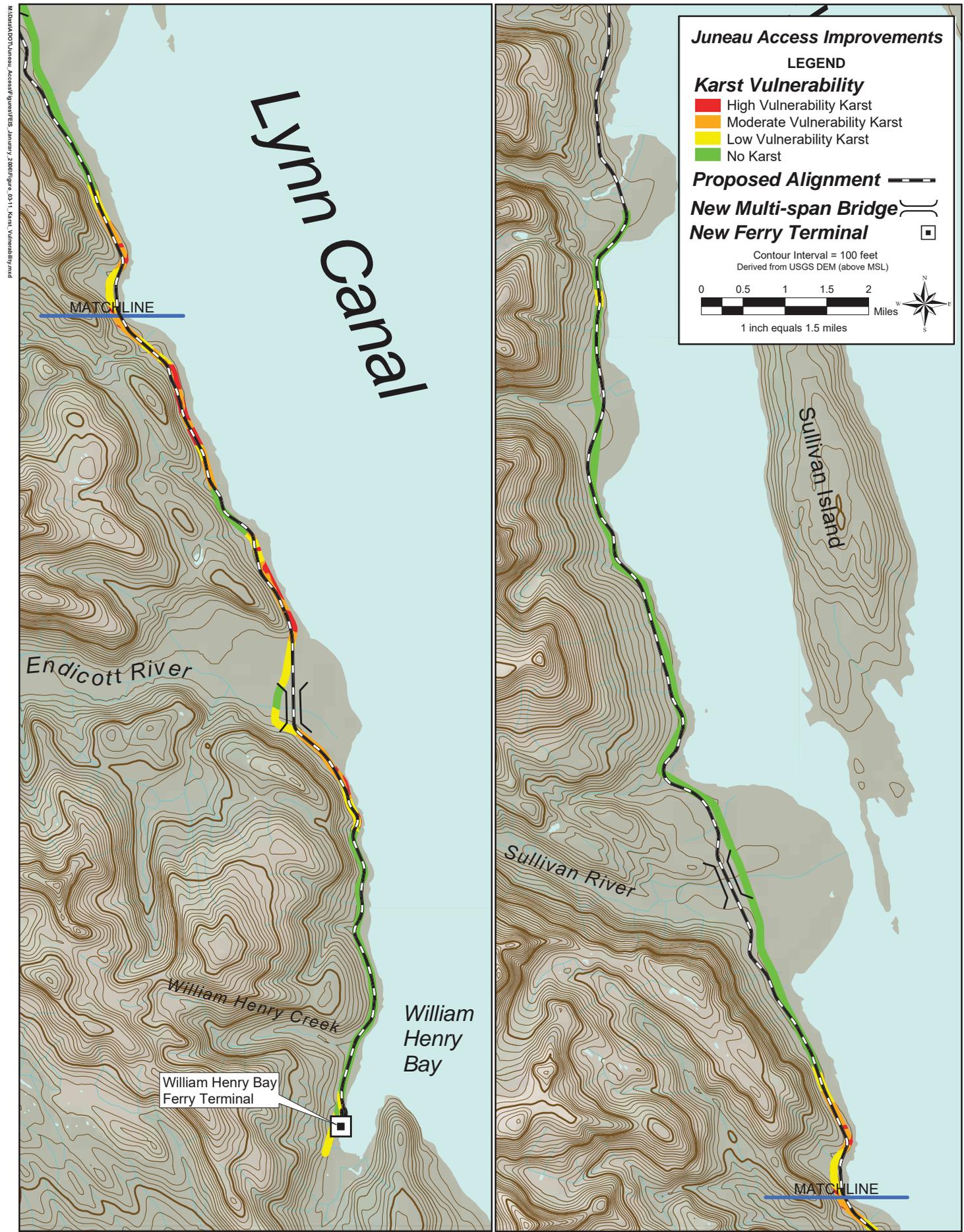


Figure 3-10
Karst Vulnerability for West Lynn Canal Area

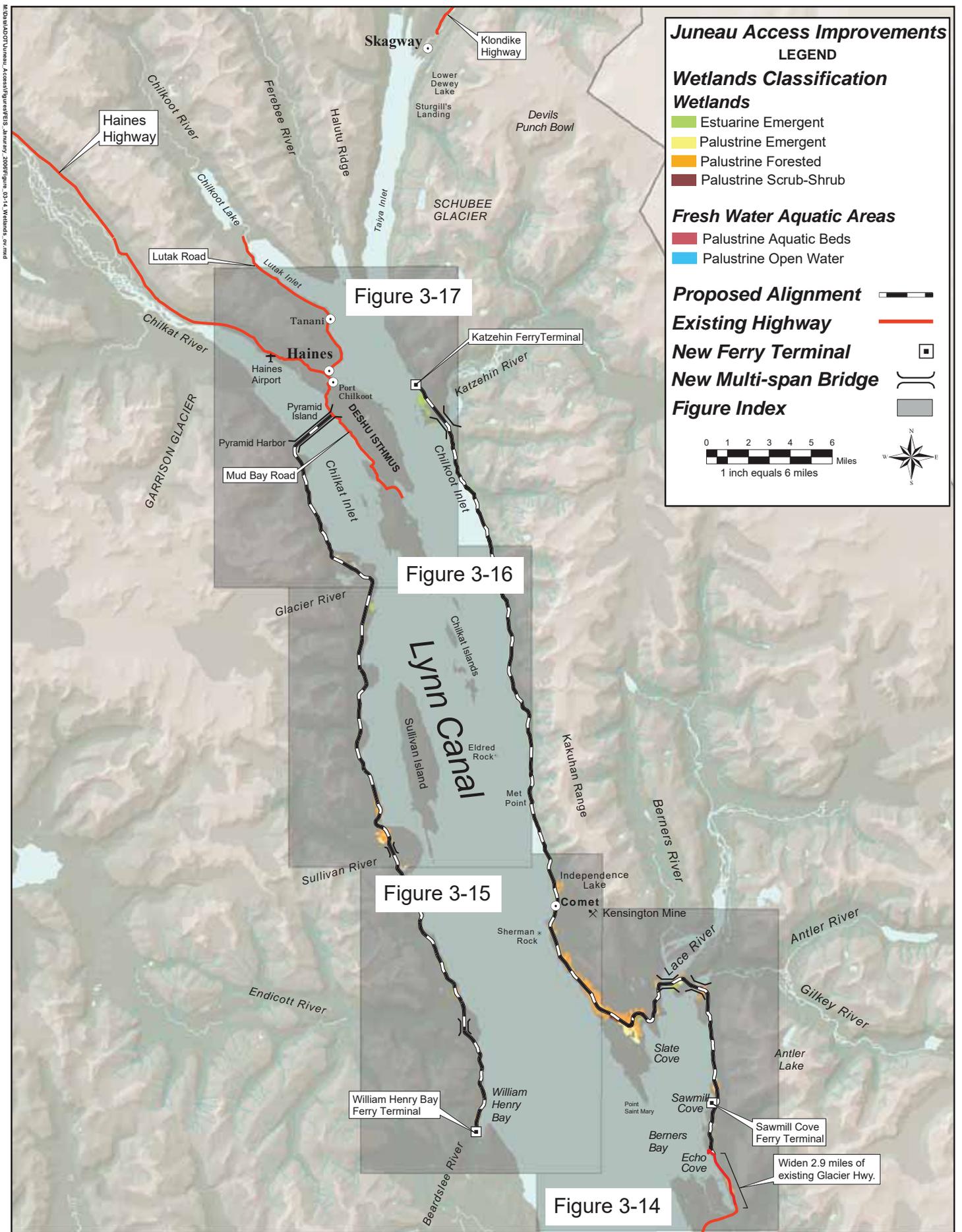


Figure 3-13
Wetlands Classifications Figure Index

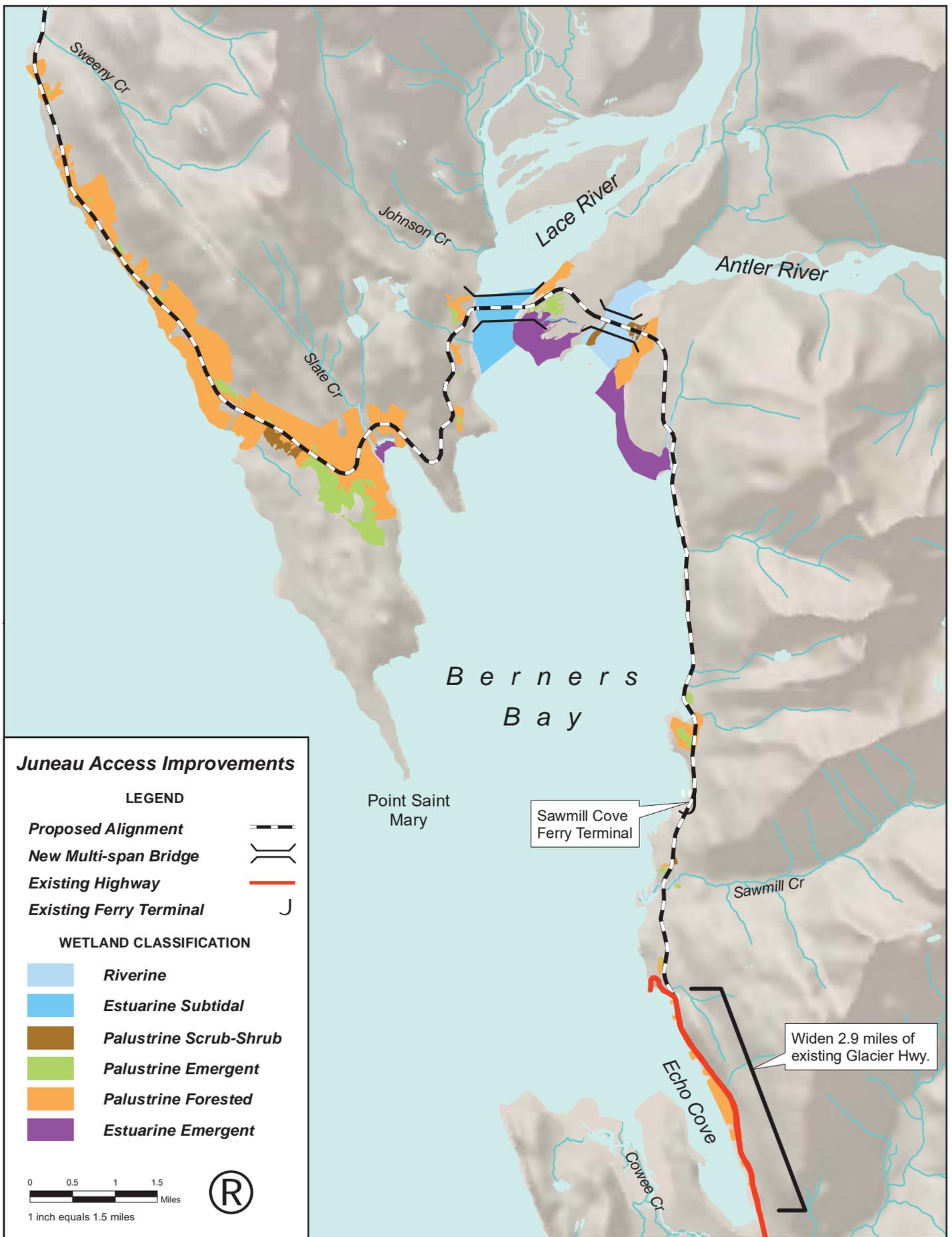


Figure 3-14
Wetlands Berners Bay

M:\Data\4007\Juneau_Access_Improvements\Figures\Fig3-15_January_2008\Figure_03-15_Wetlands.mxd

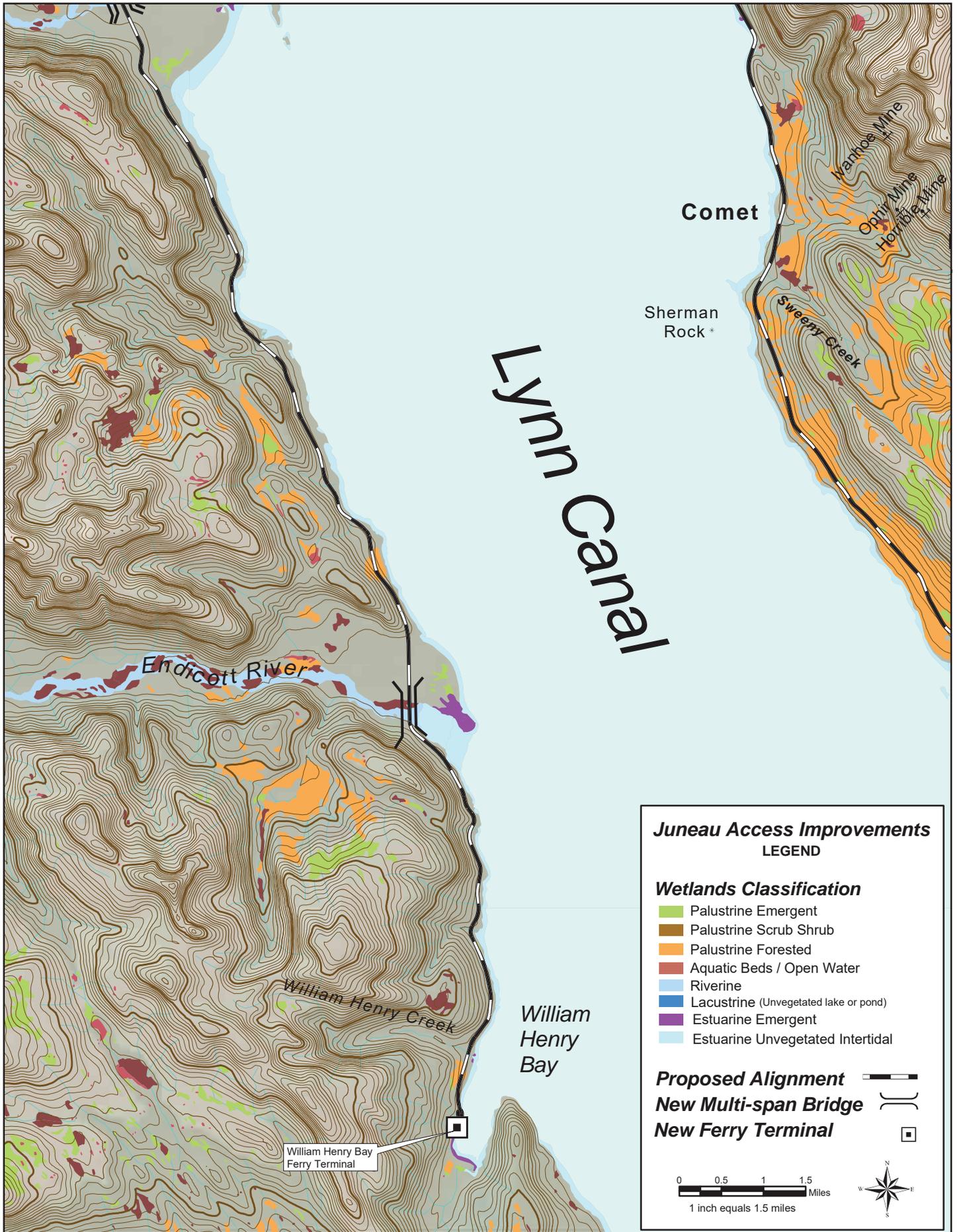


Figure 3-15
Wetlands Classifications for William Henry Bay Area and Comet Area

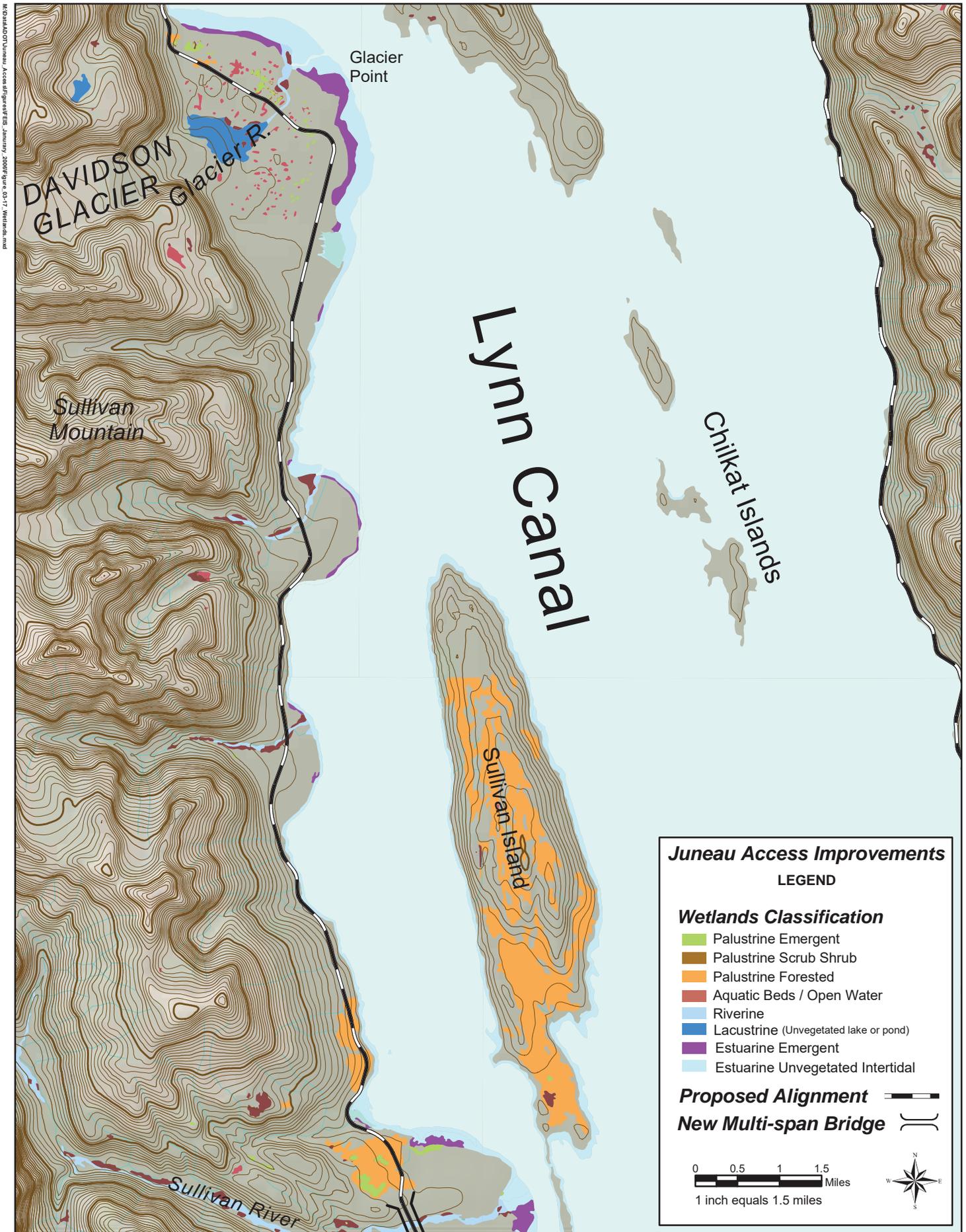


Figure 3-16
Wetlands Classifications for Sullivan River Area

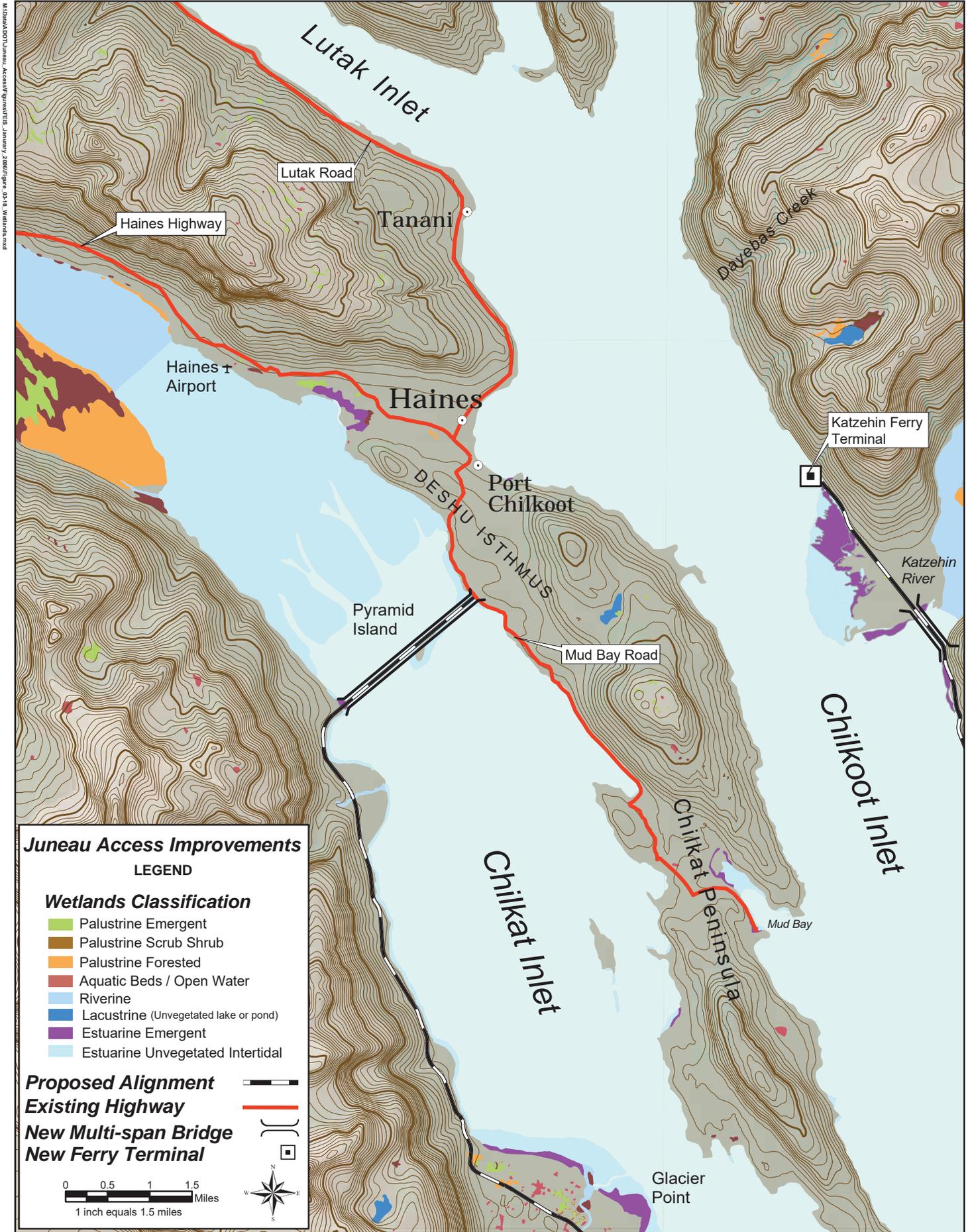


Figure 3-17
Wetlands Classifications for Haines Area

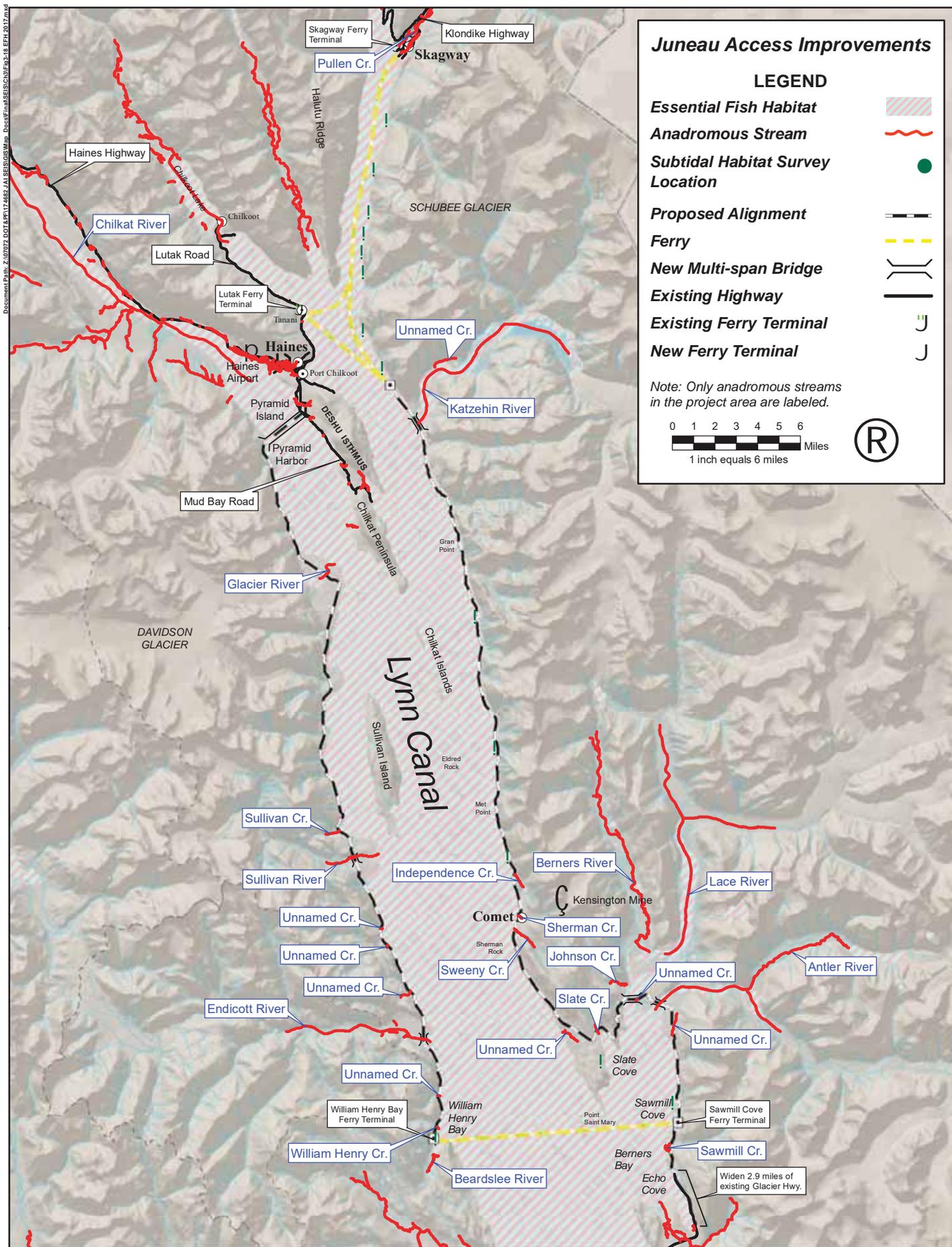
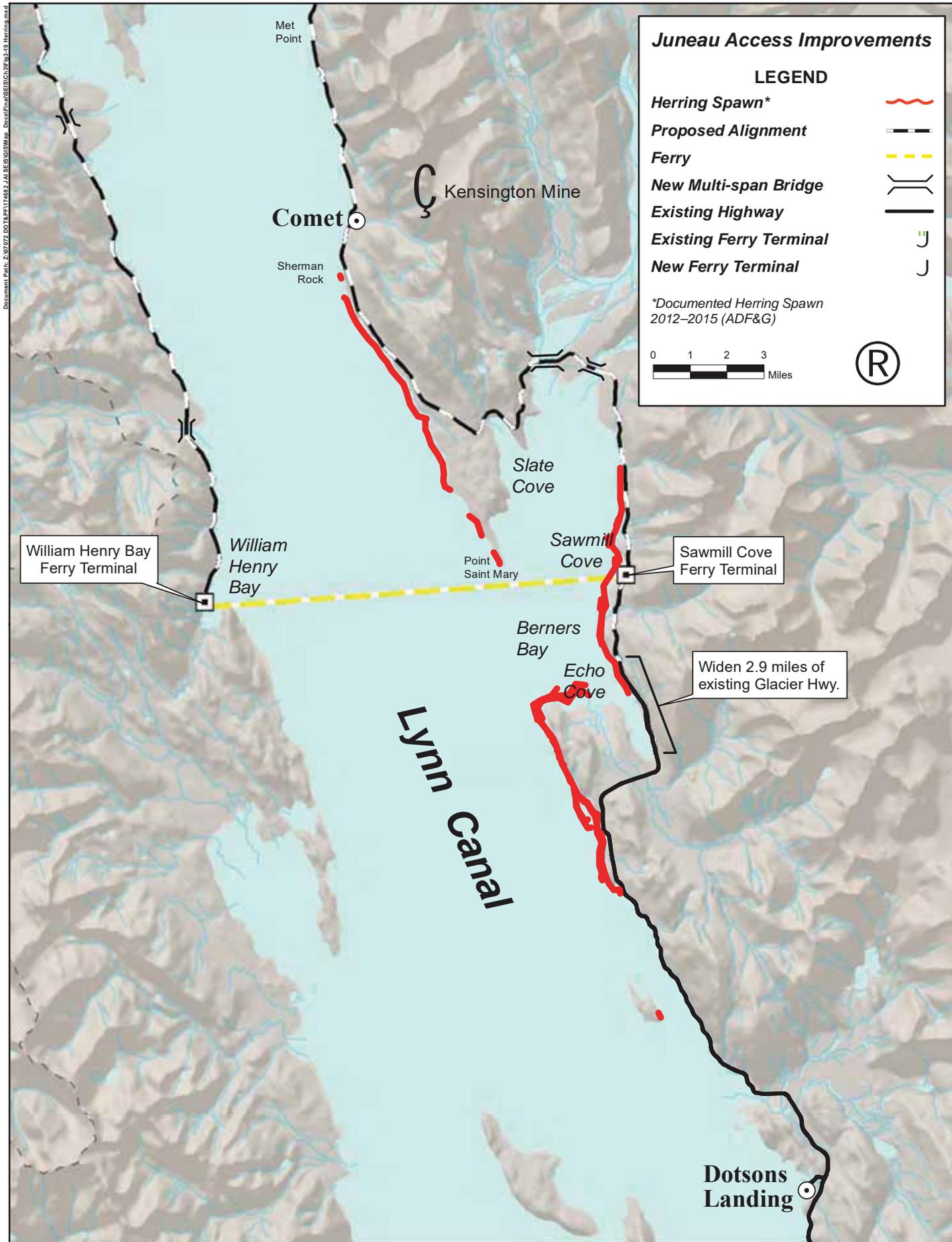


Figure 3-18
Essential Fish Habitat Including Anadromous Fish Streams



Document Path: Z:\0707_001\PT\174862\JAI\SEIS\GIS\Map_Docs\Final\SEIS\CH3\Fig3-19_Herring.mxd

Figure 3-19
Herring Spawn

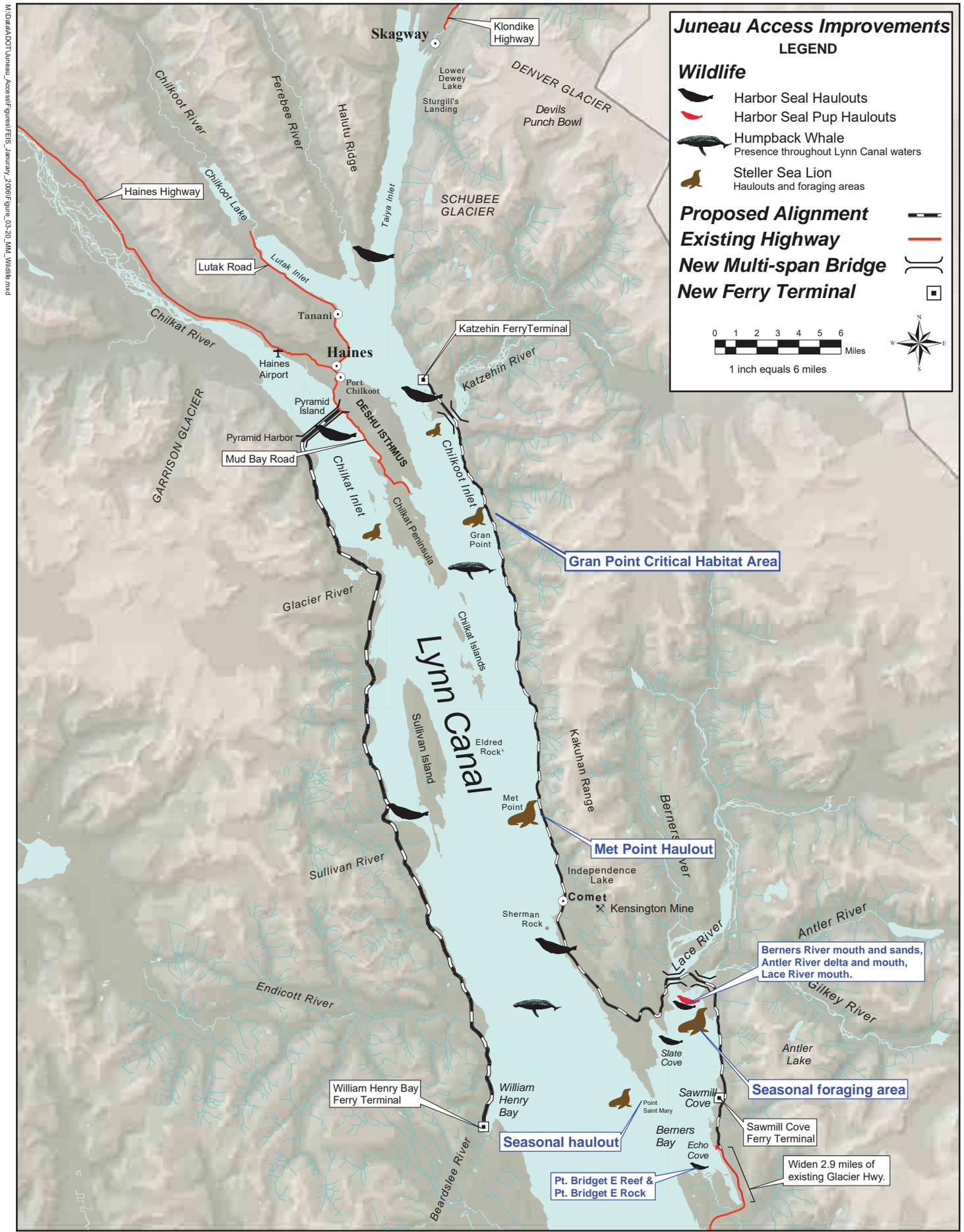


Figure 3-20
Marine Mammal Concentrations in Lynn Canal

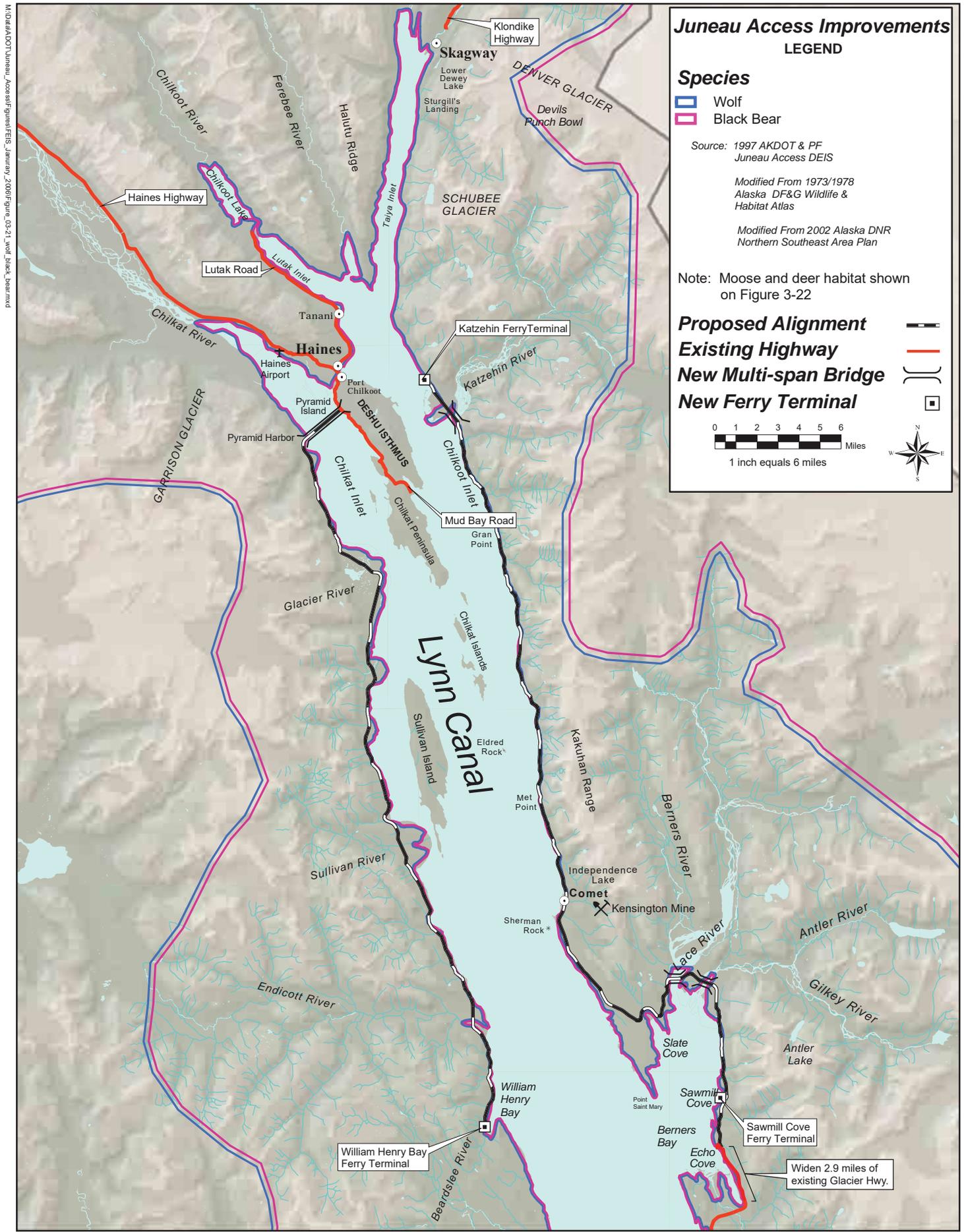


Figure 3-21
Wolf and Black Bear Habitat in Lynn Canal

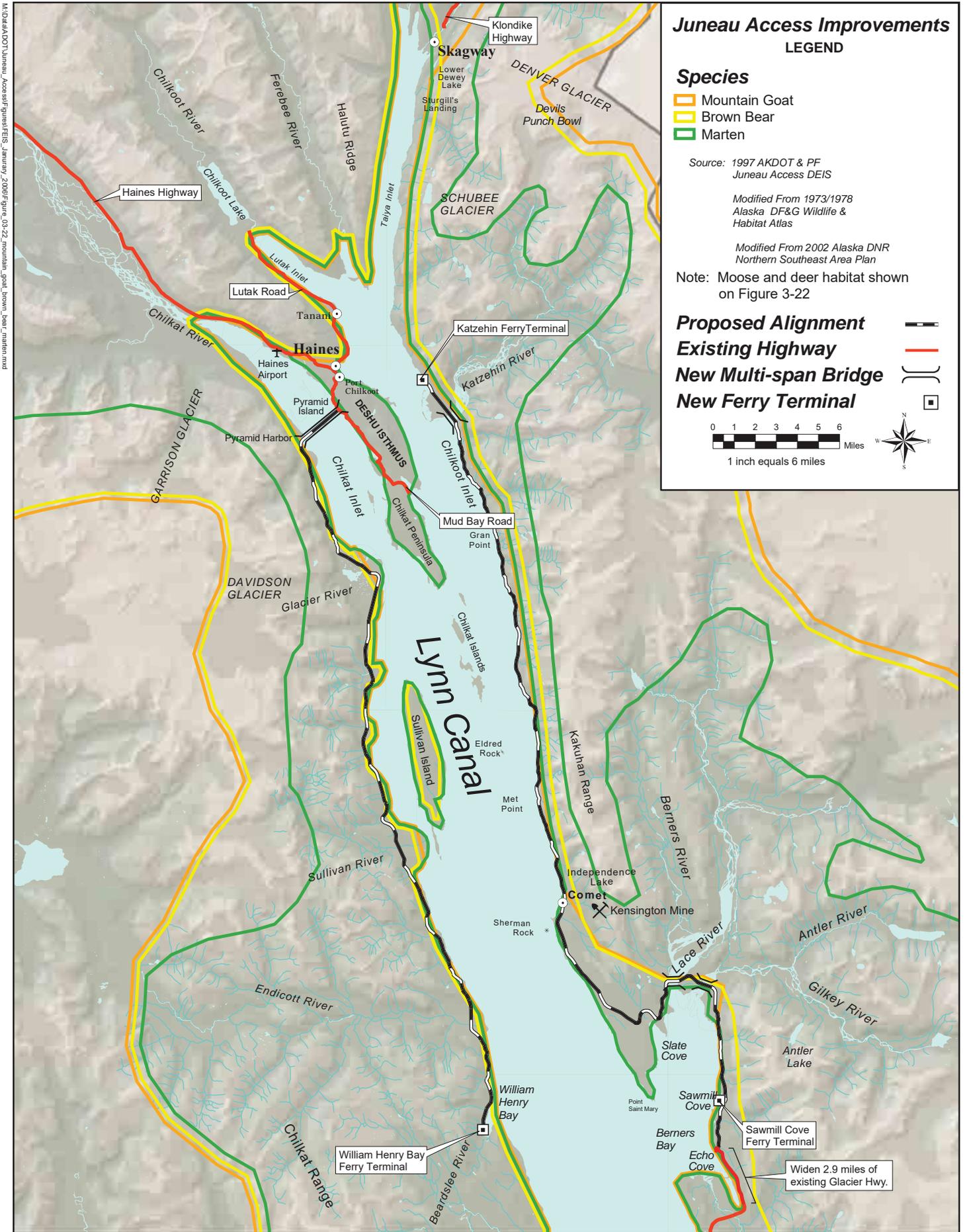
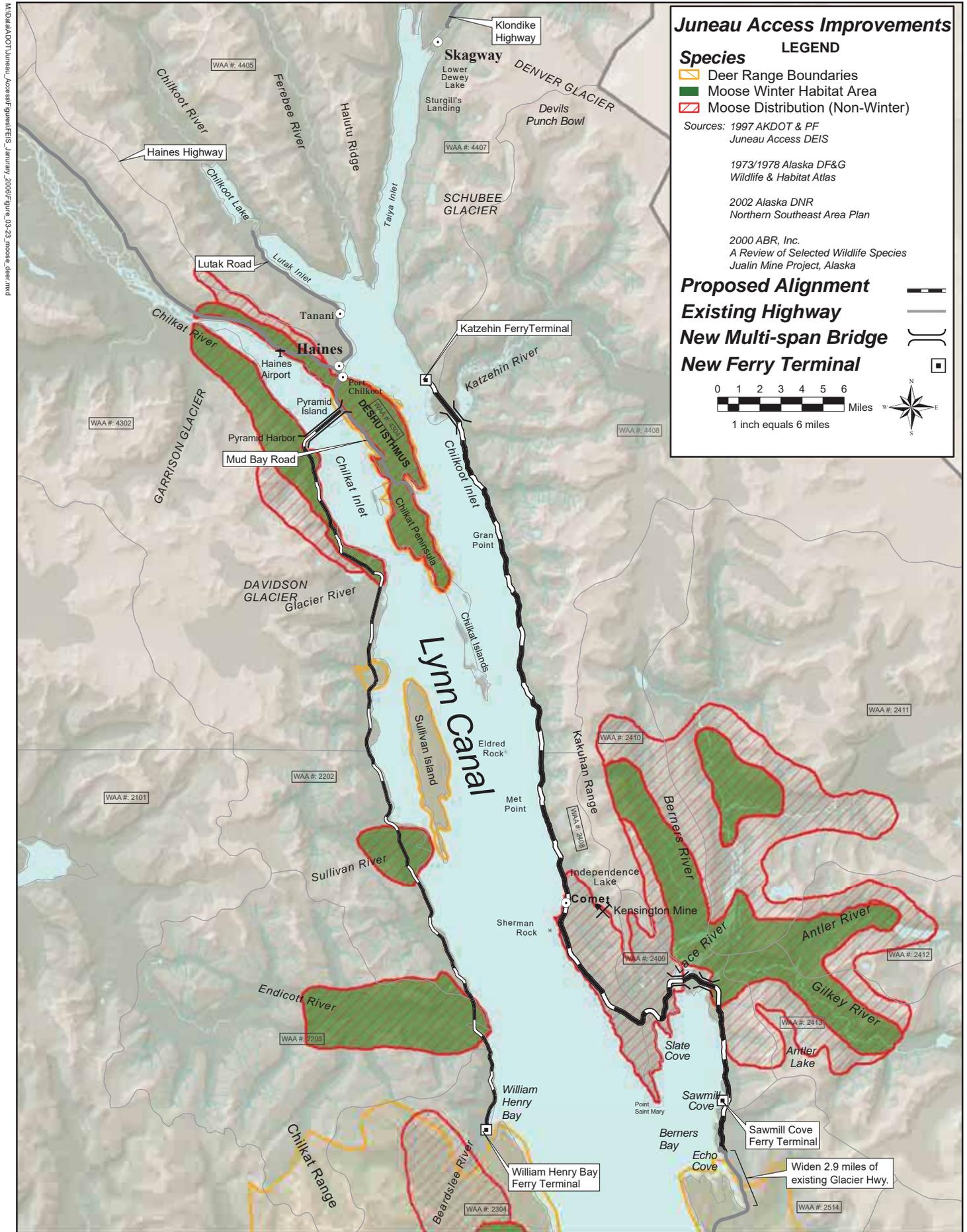


Figure 3-22
Mountain Goat, Brown Bear and Marten Habitat in Lynn Canal



M:\0164\DOT\Juneau_Access\figures\FEIS_Juneau\Figure_03-23_moose_deer.mxd

Figure 3-23
Moose and Deer Habitat in Lynn Canal

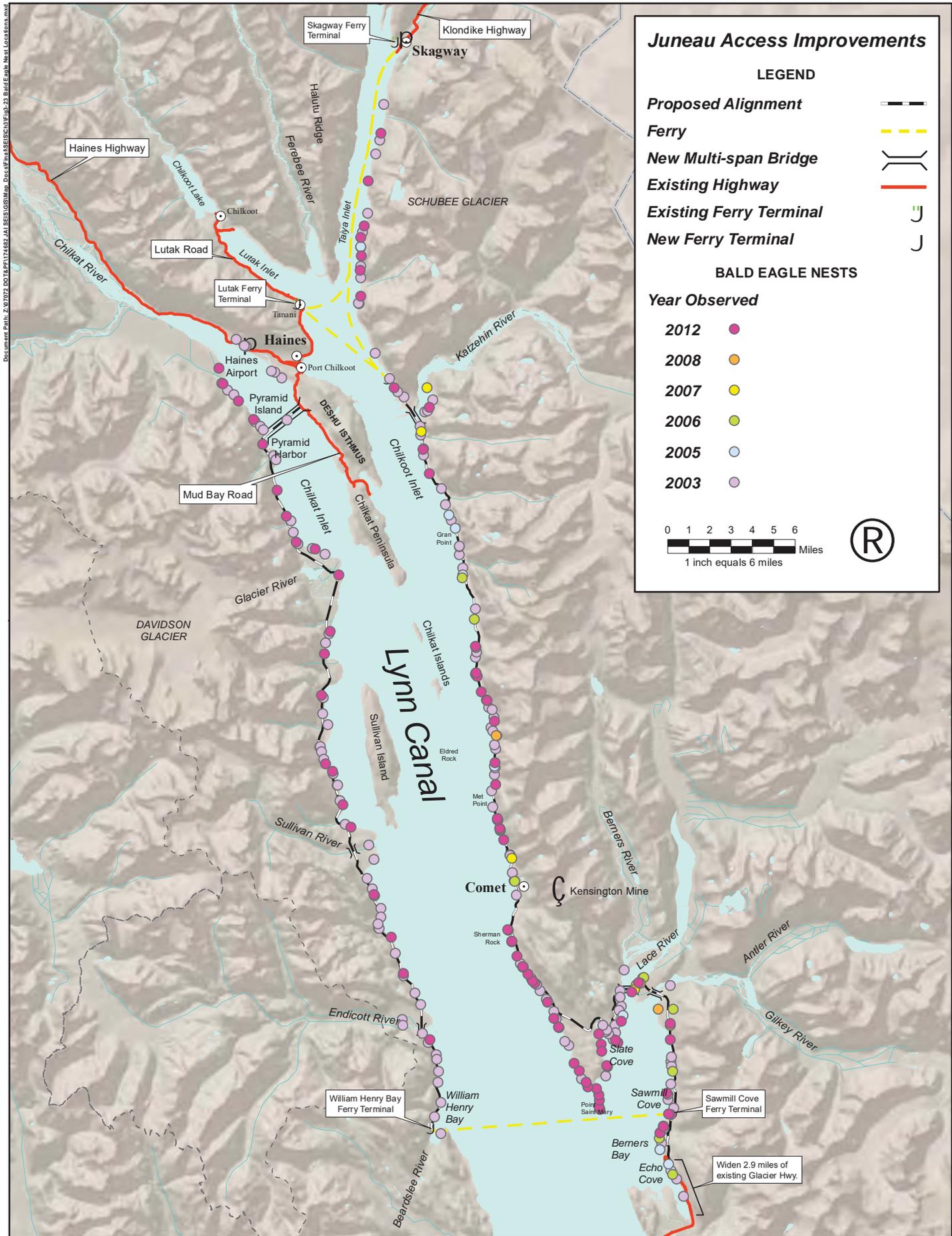


Figure 3-24
Bald Eagle Nest Locations

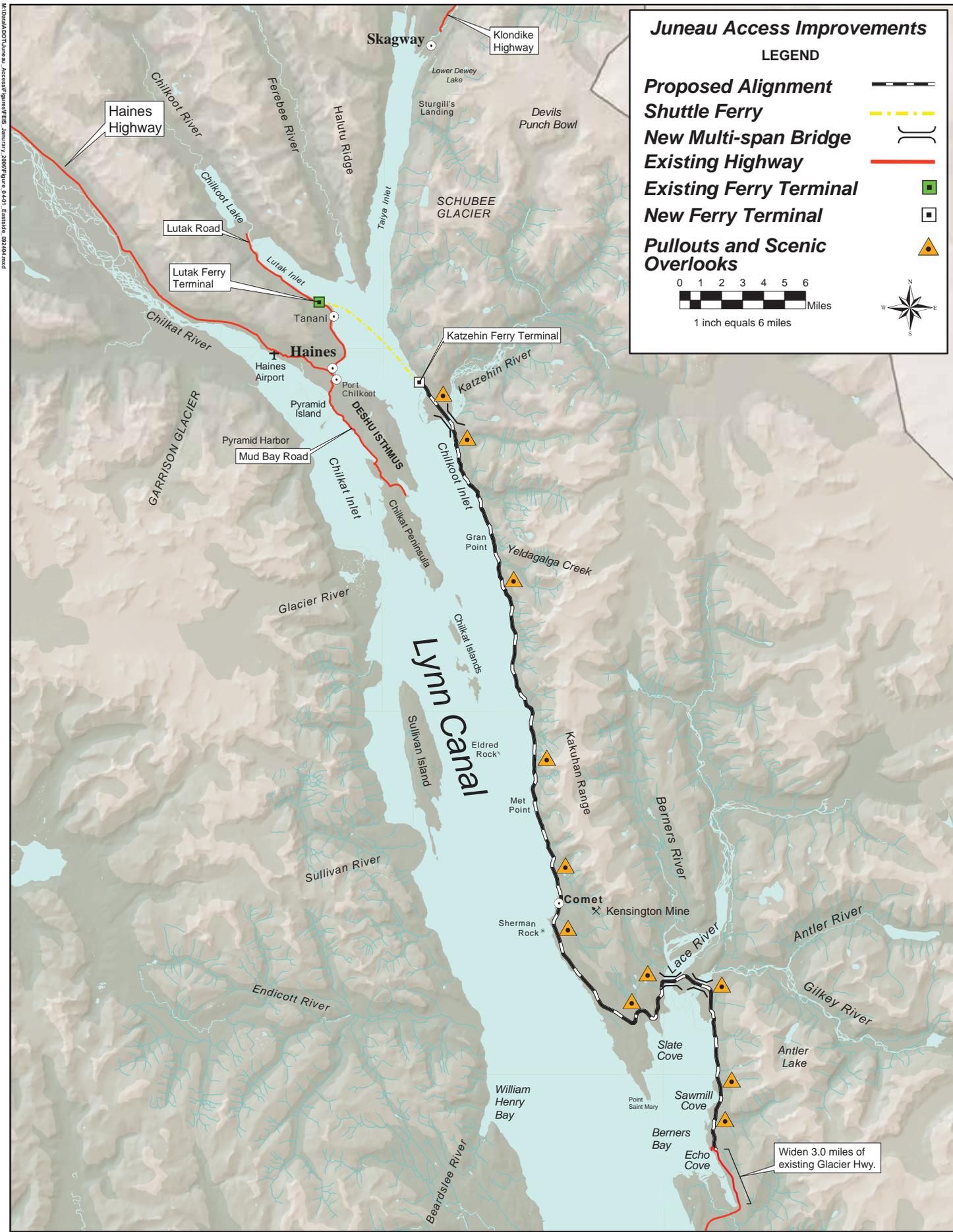
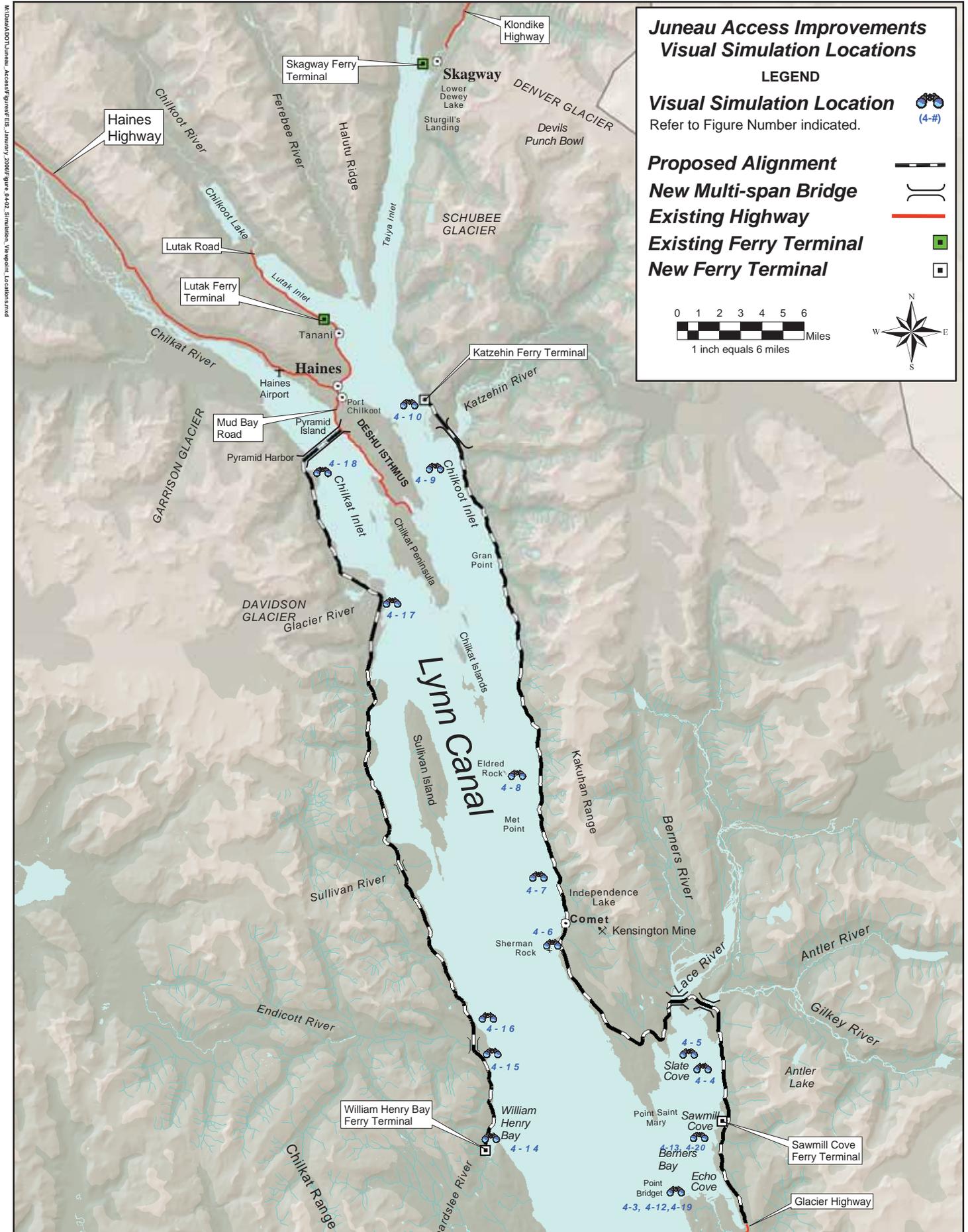


Figure 4-1
Proposed Pullouts and Scenic Overlooks for Alternative 2B



**Figure 4-2
Visual Simulation Locations in Lynn Canal**

AFFECTED ENVIRONMENT



ENVIRONMENTAL CONSEQUENCES



See Figure 4-2 for location

Figure 4-3
Visual Simulation of Alternatives 2B and 3
from Point Bridget Looking East

AFFECTED ENVIRONMENT



ENVIRONMENTAL CONSEQUENCES



See Figure 4-2 for location

Figure 4-4
Visual Simulation of Alternative 2B from
Berners Bay South of Antler River Looking East

AFFECTED ENVIRONMENT



ENVIRONMENTAL CONSEQUENCES



See Figure 4-2 for location

Figure 4-5
Visual Simulation of Alternative 2B from Berners Bay at
Antler, Lace, and Berners River Delta Looking North

AFFECTED ENVIRONMENT



ENVIRONMENTAL CONSEQUENCES



See Figure 4-2 for location

Figure 4-6
Visual Simulation of Alternative 2B from Lynn
Canal at Sherman Point Looking East

AFFECTED ENVIRONMENT



ENVIRONMENTAL CONSEQUENCES



See Figure 4-2 for location

Figure 4-7
Visual Simulation of Alternative 2B from Lynn
Canal North of Comet Looking East

AFFECTED ENVIRONMENT



ENVIRONMENTAL CONSEQUENCES



See Figure 4-2 for location

Figure 4-8
Visual Simulation of Alternatives 2B from
Lynn Canal at Eldred Rock Looking East

AFFECTED ENVIRONMENT



ENVIRONMENTAL CONSEQUENCES



See Figure 4-2 for location

Figure 4-9
Visual Simulation of Alternatives 2B from Lynn Canal South of Katzehin River Looking East

AFFECTED ENVIRONMENT



ENVIRONMENTAL CONSEQUENCES



See Figure 4-2 for location

Figure 4-10
Visual Simulation of Alternative 2B and Katzehin
Ferry Terminal from Chilkoot Inlet Looking East

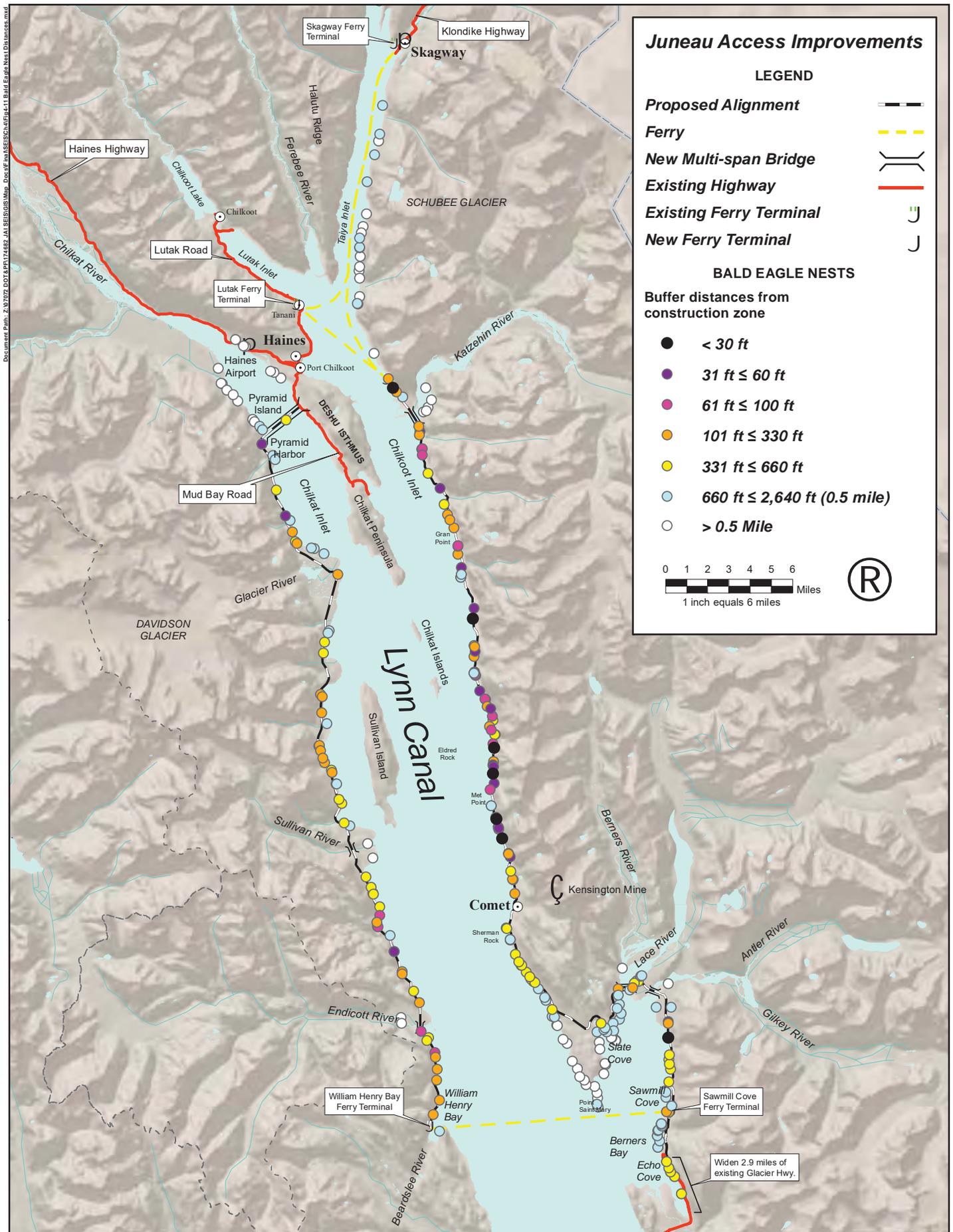


Figure 4-11
Bald Eagle Nest Distances from Alignment Centerline

AFFECTED ENVIRONMENT



ENVIRONMENTAL CONSEQUENCES



See Figure 4-2 for location

Figure 4-13
Visual Simulation of Alternative 3
from Point Bridget Looking East

AFFECTED ENVIRONMENT



ENVIRONMENTAL CONSEQUENCES



See Figure 4-2 for location

Figure 4-14
Visual Simulation of Alternative 3
from Berners Bay at Sawmill Cove Looking East

AFFECTED ENVIRONMENT



ENVIRONMENTAL CONSEQUENCES



See Figure 4-2 for location

Figure 4-15
Visual Simulation of Alternative 3 William Henry Bay
Ferry Terminal from William Henry Bay Looking West

AFFECTED ENVIRONMENT



ENVIRONMENTAL CONSEQUENCES



See Figure 4-2 for location

Figure 4-16
Visual Simulation of Alternative 3 from Lynn
Canal at William Henry Mountain Looking West

AFFECTED ENVIRONMENT



ENVIRONMENTAL CONSEQUENCES



See Figure 4-2 for location

Figure 4-17
Visual Simulation of Alternative 3 from Lynn Canal at Endicott River Delta Looking West

AFFECTED ENVIRONMENT



ENVIRONMENTAL CONSEQUENCES



See Figure 4-2 for location

Figure 4-18
Visual Simulation of Alternative 3 from Lynn Canal at Davidson Glacier Looking West

AFFECTED ENVIRONMENT



ENVIRONMENTAL CONSEQUENCES



See Figure 4-2 for location

Figure 4-19
Visual Simulation of Alternative 3 from Chilkat Inlet South of Pyramid Island Looking North

AFFECTED ENVIRONMENT



ENVIRONMENTAL CONSEQUENCES



See Figure 4-2 for location

Figure 4-20
Visual Simulation of Alternatives 4B and 4D
from Point Bridget Looking East

AFFECTED ENVIRONMENT



ENVIRONMENTAL CONSEQUENCES



See Figure 4-2 for location

Figure 4-21
Visual Simulation of Alternatives 4B and 4D
from Berners Bay at Sawmill Cove Looking East